





Ambon



LEFT TO RIGHT: Pintu Kota coral gardens; Zebra crab in anemone: Fishing boat on a beach of Latuhalat. PREVIOUS PAGE: Ambon coastline

Tucked away at the eastern end of the Indonesian archipelago, Maluku province consists of roughly 1000 islands scattered in the Banda Sea near New Guinea. Formerly known as the Moluccas during Dutch colonial times, the region has long attracted the attention of merchants, adventurers and explorers. Nowadays, it is attracting the attention of divers eager to explore its underwater treasures.

My journey began back in June of '05 in Singapore. While attending "Celebrate the Sea", I met Mike Hilis and John "Buck" Randolph, the owners of Unexplored Adventures. Their company is comprised of two distinct identities, Maluku Divers and Spice Island Explorers. After regaling me with tales of pristine diving, a fascinating history and a lack of tourists, I was immediately intrigued. Inevitably, the subject of the past violence came up. In 1999, tensions between Christians and Muslims flared and the resulting violence effectively put the brakes on tourism in the region for

several years.

Happily though, a peace treaty was signed in 2002 and things have been pretty quiet ever since. "There hasn't been a westerner killed here since the Second World War!" Mike added with a grin. I was sold!

Six months later, the week before Christmas, I found myself on a packed midnight flight from Jakarta bound for Ambon. I wasn't really sure what to expect; attempts to obtain information on the Internet were rewarded with 6-vear-old stories about the unrest. Descending through the clouds my eyes were greeted with verdant islands cloaked in green. Seven flights, five stopovers and countless hours after leaving home, I touched down at Ambon's beautiful new airport.

Normally, the transfer to the resort is made by a 15-minute boat ride, but due to rough weather the previous evening, they opted to pick me up by car instead. One hour after leaving the airport, I had finally arrived at the dive shop! Located

in Latuhalat, on the southwestern corner of the island, the resort is nestled across the road from the beach. Out front, the azure waters of the Banda Sea stretched out towards the horizon. Just off the beach, expanses of jagged volcanic rock could be seen offshore during low tide, contrasting sharply with the lush forest-clad hills lining the shore.

Opening in July of 2005, Maluku Divers works closely with the local community. All 14 members of the professional, welltrained staff are from the surrounding area, including dive guides Toby and

In fact, Toby is something of a celebrity. During his working stint in Manado, he discovered a new species of pygmy seahorse that was named after him!

After a virtually sleepless night on airplanes and still burdened with jet lag, I decided to take it easy on the first day. Over breakfast, I asked Buck about some of the things that had been seen that week. Upon hearing the magic words harlequin shrimp and rhinopias, my eyes





instantly lit up like a Christmas tree! I also had a chat with three quests who had arrived from Singapore a few days earlier. After hearing their enthusiastic accounts of the diving, I was beginning to wonder if the rest day was a bad idea...

Muck diving


Early the next morning, with visions of harlequin shrimps and rhinopias dancing in my head, we headed out across Ambon Bay. At first, we seemed to be headed straight for the airport. I mistakenly assumed we were on our way to pick up some more guests before the dive! We soon anchored a few metres from shore near a concrete jetty, with an array of fishing boats provid-

ing a colourful backdrop. Underwater, my eyes were greeted with a barren, rubble-strewn slope descending down to 22m. While seemingly devoid of life, there was more here than meets the eye; for this was Laha, Ambon's premier muck-diving site.

Within moments of entering the water,

the critters started coming fast and furious. The stony bottom provided the perfect habitat for snake eels. Along with the more familiar crocodile and Bonaparte's species was another variety with a massive, grey head. Underneath the muffled roar of the fishing boats, the slope was home to a collection of seahorses in colours of yellow, orange and chocolate brown.

Care had to be taken however, as the entire area was crawling with scorpionfish; devil scorpionfish, Ambon scorpionfish and false stonefish mingled with pygmy lionfish in colour phases of red, copper and yellow. The critter parade continued; during the next 50minutes, we saw hingebeak shrimp, emperor shrimps on sea cucumbers, cowfish, morays and flying gurnards. During our safety stop, we came across an enormous cluster of urchins. Many creatures could be seen hiding among and adjacent to the protective spines, including blue-eyed cardinalfish,



CLOCKWISE FROM INSET LEFT: White Pigmy Seahorse; Pulau Tiga Reef; Pintu Kota corals



X-RAY MAG: 16: 2007 EDITORIAL FEATURES TRAVEL NEWS



banded pipefish, leaf scorpionfish, dragonets, nudibranchs and a pair of giant frogfish, one green and the other black.

Back on the boat, I was grinning ear to ear! However, Toby looked rather sad, as he had searched in vain for the elusive harlequin shrimps. He came to the unfortunate conclusion that the hapless creatures had met their demise courtesy of a hungry eel. Poor Toby was so upset, he wanted to spear every eel in the vicinity and cook them all for dinner!

Laha 2

For our second dive, we motored over the other side of the jetty, but a bit further out in the bay to Laha 2. Descending to 17m, the terrain here was

slope. While the elusive rhinopias didn't make an appearance, there were plenty of other fascinating subjects on hand. Jawfish were everywhere; their dark blue faces, punctuated with gold eyebrows, peered out at us from their protective burrows. Toby beckoned me over to show me an unusual fish with a red head and blue body sitting on the sand. He later told me it was a jawfish, but unlike any I'd seen before.

Subsequent visits over the next ten days revealed a mind-boggling assortment of critters, including flamboyant cuttlefish, stargazers, blennies, cockatoo waspfish and froafish in a rainbow of colours.

At the end of my last dive at Laha, Toby brought me a real treat. Balanced precariously between two metal rods,

was a jewel-like red and white fire urchin. Perched on top were four zebra crabs and a pair of Coleman shrimp! I photographed to my heart's content until my air was nearly gone. Then, Toby gingerly picked it up and carried it back to its original position further down the slope. I could have easily spent my entire trip diving this site alone!

Pristine diving

Ambon, along with the neighbouring islands of Haruku, Saparua, and Nusa Laut, are blessed with literally hundreds of dive sites. Unlike in some other parts of Indonesia, dynamite and cyanide fishing are virtually unknown here and the reefs are healthy and thriving. A wide variety of superb locations are

within a 20-minute speedboat ride from Maluku Divers. Nus Point features a slope dropping down to large bommie at 32m. An early morning dive here is good for sighting blacktip reef sharks, along with Napolean wrasse and turtles. Higher up is another bommie with luxuriant coral growth and lots of reef fish.

Nearby Mahai has a nice wall descending down to 37m. Abundant coral growth is found here, including tubastreas and some big fan corals at 24m. In the shallows, the bottom is carpeted with a luxuriant meadow of golden-hued hydroids. Look but don't touch! Above, waves could be seen crashing along the rocky shoreline, while sunbeams added a magical touch.

Without a doubt, one of Ambon's



LEFT TO RIGHT: Red Pigmy Seahorse;

Peacock Mantis Shrimp; Tanjung Sial

noticeably different. In contrast to Laha

growth were dispersed across the sandy

1, rocky outcrops accented with coral



Spice Trade History

Despite the lack of tourists, a human presence has been in these islands for 1000 years. However, it wasn't the idyllic beaches or swaying coconut palms that attracted the first visitors. These are the fabled Spice Islands, home to some of the most hotly contested commodities in history: cloves, nutmeg and mace. Though native to the region, cloves were originally discovered on the islands of Ternate and Tidore located off Halmahera. Nutmeg and mace (the lacy red aril that surrounds the nutmeg seed) originated from the two small islands of Run and Ali, located south of Ambon in the Banda Sea.

The Banda people, the islands' original inhabitants, once traded extensively with India and possibly even China and Africa. Arab spice merchants arrived around the 9th century AD, setting up a trade monopoly with the Moluccas that spawned sultanates and mini empires throughout the archipelago. For five hundred years, the Arabs held a

monopoly on the spice trade and kept the location a closely guarded secret. It was the Arab traders that introduced nutmeg to the European palate, a move that ultimately sealed their commercial doom. It was only after Vasco de Gama successfully rounded the horn of Africa that the way was paved for European explorers to try and locate the source of the fragrant treasure. The race was on!

The Portuguese were the first to arrive. In the 16th century, the 18 survivors of Magellan's original expedition of 230 aboard the Victoria (Magellan himself was killed in the Philippines) returned to Spain with over a ton of cloves. Not only was this precious cargo enough to eradicate the Spanish monarchy's looming debt, it made the sailors wealthy

The Spanish eventually wrestled control from the Portuguese, only to lose their holdings to the Dutch, who founded the Dutch East India Company. Cloves were planted on Ambon, which subsequently became the centre of the region's spice trade. The company was all-powerful, and controlled the region with brutal effiency. Harsh laws were enacted, including the death penalty for the illegal possession of nutmea.

The Dutch monopoly came to an end courtesy of a shrewd Frenchman by the name of Pierre Poivre. In a cunnina move, Poivre (Latin for pepper) managed to sneak out a handful of nutmeg fruits preserved in brine. Hence, Peter Piper and his pickled peppers!

Within eight years, nutmeg trees were growing in Mauritius and the importance of the Spice Islands waned. Today, more nutmeg is grown in Grenada in the Caribbean and more cloves in neighbouring Sulawesi. It's hard to believe these tiny spices, common in any modern supermarket, had so much impact on world history.

crown iewels is Pintu Kota. On the shoreline, a natural archway, created by continuous erosion, spread above the water, along with a number of caves etched into the rock face. The surface currents here can be absolutely fierce! On one dive, it took a monumental effort to pull myself along the rope at the side of the boat in order to reach the mooring line. I was nearly out of breath and I had yet to descend! Fortunately, the current diminished noticeably by the time we reached the bottom. The rugged landscape along the shoreline continued underwater, with the centrepiece being a magnificent underwater arch mirroring the one on the surface. Underneath, surgeonfish and yellowtail fusiliers congregated in

large numbers. Descending further, we headed to a vantage point on the other side of the arch. The waters beyond are susceptible to strong currents, making it a magnet for big fish. Napoleon wrasses were quite prolific, along with large numbers of Oriental and harlequin sweetlips. On occasion, mantas can be found frolicking in the current. The visibility was superb, extending to approximately 35m. It was so clear in fact, that even at a depth of 32m, colours were still plainly visible. While enthralled by the show before me, I heard the frenetic banging of tank somewhere in the distance. I found out later that four big Napoleons were posing together right in front of Buck and he was frantically trying to get my attention!

TOP LEFT: Cloves and spices. INSET: Whole nutmeg and mace, which is the red stringy skin wrapping the kernel



X-RAY MAG: 16: 2007



CLOCKWISE FROM LEFT: Ceratosoma: Blue Jawfish; Fisherman with catch; Whole nutmeg; Cuttlefish and leaf

Before I knew it, deco reared its ualy head. Ascending to the shallower water inside the arch, I sat down before a large fan coral and waited. Before long, the curious surgeonfish came in close to check me out. From a depth of 12m and up, spectacular swathes of coral decorated the rugged terrain. A glittering mosaic of fish billowed amongst them, including cardinalfish, Moorish idols, butterflyfish, fusiliers and lionfish.

At nearby Hukurila Cave, Buck had something special to show me. Descending through an opening reminiscent of a big chimney, we descended to a 24m. The site isn't really a cave but more of an enormous swim-through. The bottom had a healthy abundance of corals and barrel sponges. However, it was one particular fan

coral that Buck wanted to show me. In it was a tiny pyamy seahorse. I marvelled as to how they even found it in the first place, as it was smaller than my baby fingernail. Even more remarkable was its colour. This specimen was white with minute red spots!



One day, we made a very special trip. As the first blush of dawn kissed the horizon, we set out for the 90minute trip to Seram. Fisherman perched on rocky outcrops, while children waved joyfully as we passed by. The northern portion of the island is predominantly Muslim, with the shiny domes of mosques accenting the villages fringing the shoreline.

The first site of the morning was Tanjung Sial, situated at the extreme southwestern tip of Seram Island. Translated as Bad Luck Point in the local dialect, it's aptly named, as many boats have been lost here due to the fierce currents that converge off shore. As the boat couldn't anchor too close to the point due to the currents, we



would have to swim along the wall just offshore to reach our destination. This was one seriously vertical wall! The sheer sides, plunging down to the depths, were practically devoid of growth. The current started to pick up as we approached the point. Along the way, a school of around 20 bumphead parrotfish passed

by overhead. By this time, the wall had transformed into a slope and coral growth appeared. Sheltered areas provided a respite from the strong currents.

A few more bumpheads made an appearance; the big fish were shy though and fled if you got too close. A hawksbill turtle was more compliant, however, and posed for my camera.

Towards the end of the dive, Toby swam over to check on my air. As I was getting low and we had to do our safety stop in open water, he indicated for me to follow him up. I inflated my BCD, but nothing seemed to be happening. It was then I realized that a very strong down current was pulling me down. A lot of inflation was required before I was able to ascend. After the safety stop, I realized we had surfaced in the midst of a mini-whirlpool! Fortunately, we got out of it pretty quickly and, by the time the boat









Map of Indonesia with Ambon highlighted; Blenny in a bottle

Ambon

picked us up, we were some distance from shore.

Our surface interval was made at a beautiful white beach on Seram Island. Seram is much bigger than Ambon but has a fraction of its population. The wild interior is cloaked with extensive tropical rainforest with many species of parrots. After making a second dive at Tanjung Sial, we headed back towards Ambon and the island of Pulau Tiga where we had our surface interval and lunch.

Pulau Tiaa

While not the location from the Survivor TV show. this Pulau Tiga was truly a world-class site! Upon descending to 24m, a short swim led to the edge of a large drop-off. After taking a seat on a barren section of the slope, we sat back and watched the show unfold. This site could easily be renamed the fishbowl, as an endless procession of species paraded by. A large school of surgeonfish was joined by fusiliers, bannerfish, long-nosed emperors, bluefin trevally, Napoleon wrasse and a few bumphead parrotfish. Giant trevallies have also been sighted here.

I could have easily spent the entire hour right on that spot, but my computer had other ideas. Reluctantly, I headed for shallower water. The dive would have been impressive enough already, but the sights kept on coming. The slope was shrouded with a riot of corals bursting with colour. Cauliflower corals competed for space with profusion of multicoloured fan corals and large barrel sponges. Tuna patrolled overhead, while the occasional turtle swam by out in the blue.

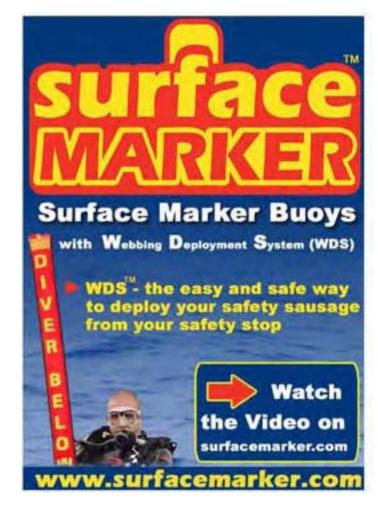
The site is also home to some super-sized groupers. Buck related a story of one of his encounters. On one occasion, he had been intently studying a nudibranch, when he turned around and found himself face-to-face with behemoth nearly four metres long, with a mouth wide enough to swallow a man's head! "It was the most terrified I've ever been in over 20 years of diving," related Buck. However, the big fish meant him no harm; it was merely curious. After a few moments, it swam away, leaving the shaken diver staring in awe!


Island Cuisine & Culture

That evening, a farewell party was arranged for the Singaporeans for their final night in Ambon. A traditional Ambonese dinner was prepared, starting off with some incredibly fresh tuna sashimi. The main courses followed, including koho koho (tuna salad), ikan bakar (smoked tuna), cholo cholo (dipping









CLOCKWISE FROM ABOVE: Bonaparte's Snake Eel; Pulau Tiga corals; Yellow Seahorse

sauce with tomato and spices) along with side dishes of sweet potatoes, manioc and boiled bananas. Traditional Mollucan cuisine is quite healthy, as no oil is used in the preparation of the various dishes.

After dinner, we were treated to music. A lot of the staff joined in to perform some traditional Ambonese songs. Everyone sang very well, with terrific harmony. Ambon is the musical heartland of Indonesia and Ambonese

Before I knew it, Christmas Day had arrived. As a majority of the staff is Christian, they had the day off. After a late broakfast of pasi garang, John Alia

late breakfast of nasi goreng, John, Alia and I strolled over to the local Protestant church. The voices of several hundred parishioners flowed out, along with the strains of a charmingly out-of-tune brass band playing hymns. Built in 1984, the church can seat 704 worshippers at a time. The ornately carved wooden chairs were fashioned in Jepara in Central Java, an area famous for its teak carving. All were donated by individuals, some as far away as Amsterdam. As the service concluded, throngs of people streamed outside, everyone dressed in

We wandered inside, where we met the minister. A jovial man, he said it didn't matter whether you were Christian,

their finest for the service.

Muslim, Buddhist or Hindu; the important this was to be a good Christian, Muslim, Buddhist or Hindu. "It doesn't matter what religion you follow, as long as you follow the essence of it." Well put. Initially, I thought this would be a rest day due to the holiday. Luck prevailed in the afternoon, however, as Buck managed to secure a boatman. Nus also agreed to come along. I finally got to fulfill a long-time dream: to go diving on Christmas Day!

Wreck diving

All week, Buck had been raving about a great wreck he wanted me to see. Located in the bay across from Ambon town, it is the remains of a Dutch cargo ship sunk during WW11. While details remain sketchy, it is believed to have been deliberately sunk by the Dutch to keep it out of Japanese hands. It is

also BIG, being around 100m in length. Resting on a slope, the stern lies in shallower water, with the uppermost portions rising to 12m. The fore deck is at a depth of 32m, so bottom time can end up being relatively short.

Marking the site was a huge rusty mooring platform. There was no current as we made our descent down the mooring line. The imposing silhouette of the vessel soon became perceptible in the gloom. While visibility can range anywhere from 6-15m, it was definitely on the lower end of the scale. Despite being encrusted with all manner of growth, the vessel's features were still recognizable. Abundant tubastrea corals branched outwards from the sides. Numerous clusters of bubble corals carpeted the upper deck, while yellow and blue tunicates added splashes of colour. Prolific fish life congregates around the







CLOCKWISE FROM TOP LEFT: A pair of Frogfish; Scorpion Leaffish; Clown Frogfish; Stargazer Snake Eel

seamoths, nudibranchs and flatworms. Every day, on the same spot on the wall, sat a beautiful little clown frogfish. On my last night dive, with one more shot left on the camera, he yawned for me!

Background

Over a delicious Christmas dinner of soto ayam (Indonesian chicken soup), I asked Buck how he came to be in Ambon. A helicopter pilot by profession, he has flown humani-

tarian and search-and-rescue missions around the world, providing aid to victims of plane crashes, sinking ships, war zones and natural disasters, including the Asian Tsunami. While flying in food and

wreck, including large numbers of yellow snappers and big-eye trevally. A trio of eagle rays are also known to frequent the vicinity, but are shy and usually

vanish at the appearance of divers. The wreck is equally fascinating to macro

moments of our descent, Nus pointed out a perfectly camouflaged orange froafish perched on top of a pipe. The vessel's surface is riddled with nooks and crannies, providing home to a myriad of froafish of all sizes and colours. Also present in great numbers are some very large and well-camouflaged scorpionfish. At one point, while trying to take a photo, I nearly put my hand on one! The upper deck is home to some very large nudibranchs, peacock mantis shrimps, blennies and vivid purple tubeworms. Barramundi cod, uncommon in many

other areas, were also abundant. As the wreck is so large, it is impossible to see everything on one dive. Many dives are needed to appreciate all the site has to offer. The wreck is also penetrable and quite suitable for novices.

Night diving

For superlative night dives, the resort's

own house reef can't be beat! Literally right across the road from the dive shop, just off the beach, it consists of a sandy bottom with huge rocky outcrops festooned with coral, sponges and tunicates.

This is the home of big macro! Crustaceans are particularly abundant here. The numerous crevices and overhangs along the walls provide refuge for spiny lobsters. Along with the adults were some colourful juveniles with their blue and white tails and white antennae. Slipper lobsters were also common, including the biggest specimen I've ever seen. It must have been close to a metre lona!

The walls were literally crawling with crabs; spider crabs, orang-utan crabs, coral crabs, decorator crabs and sponge crabs. On several occasions we found a lumpy asternodotis, a huge tan-coloured nudibranch looking like a bumpy brown

pancake with gills.

Each dive revealed a fascinating assortment of subjects, including ornate ghost pipefish, flounders, a minute juvenile leaf scorpionfish, Pegasus

enthusiasts.

Within



CLOCKWISE FROM LEFT: Emporer Shrimp on coral; Fast Nudibranch; Two Cuttlefishes; Moray Eel

> On my last afternoon, Buck

buds drying in the hot, tropical sun.

The guys have big plans in the works. A brand-new resort is currently being developed a short 10-minute tricycle ride from the dive shop. Located right on the water, the resort will feature several cottages, a restaurant and a spa surrounded by tropical gardens. All palm trees will be left standing, with the resort being constructed around them. The cottages are being prefabricated off-site and will be furnished in a traditional Mollucan style.

with the island's people and his-

Adventures was born.

tory. Wanting to do something to

The property also comes with some interesting historical relics. Along with the remnants of a trench, three Japanese bunkers are found along the shore. During the Second World War, Ambon was the scene of heavy fighting between Japanese and Australian forces. The Japanese constructed numerous trenches and bunkers all along the coast, many of which can still be seen today.

Ambon

took me for a tour of the surrounding area. In the hills above Ambon City, a picturesque and very winding road lead to Soya village. As we ascended higher, the heady aroma of cloves permeated the air. various points along the roadside were sheets, each covered with the freshly harvested

Arriving in Soya, we paid a visit to the village head and made a small donation. As this was the end of the road, we had to walk. After climbing many steps, we reached an area with a number of clove trees. Up here, the fragrant aroma of the ripening buds was even stronger. Also present, a short distance away, were some nutmeg trees. Unlike the cloves, the round, pale green fruits were not quite ripe. It's hard to believe these unassuming trees played such a major part in word history.

Afterwards, we headed back down to Ambon City. Lunch was at the aptly named Panorama café. which provided expansive views over the city. Sprawling along the meandering hillsides above Ambon Bay, Maluku's capital is home to over 200,00 people and is one of the largest cities in the entire region. Things are pretty quiet these days, although a few blocks in the downtown core still bear scars from the conflict. The wide streets are lined with many churches, including an impressive Catholic cathedral.

The people are friendly and cheerful greetings of "Hello mister!" are a common occurrence. Tourists, especially Westerners, are a rarity and the locals are genuinely happy to see them.

Final thoughts

For my last dive, John asked me where I would like to go. That was a no-brainer; it had to be Pulau Tiga! While no Napoleons showed up, the fish life was even more prolific than on our previous visit. Towards the end of the dive, I spied something gleaming atop a bed of coral. It was the reef hook one of the guests had lost four days earlier. I



scooped it up. Then it

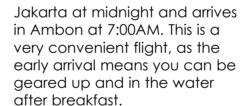
one else had

travel

suddenly dawned on me; no one else had been here since! Here was a world-class dive site and we had it all to ourselves.

In the mid 1800s, the famous

ing Ambon is surprisinaly easy. Up to four flights a day ing equipment.



If you are arriving from Singapore and connecting right away, be sure to get some rupiah before departing. I paid for my Indonesian visa on arrival (\$25.00US) and was given dollars for change. On hand to meet me was a representative from Unexplored Adventures who gave me my plane tickets for Ambon.


After rushing over to the domestic terminal to connect, I was hit with excess baggage fees (the curse of being a photographer) and they wouldn't take dollars. After somewhat heated negotiations and help from my driver, they

more information or to order finally relented and I made prints, visit his website at: a mad dash for the plane. Fortunately, they were holding it Bennepix.com ■

CLOCKWISE FROM FAR LEFT:

Ambon

Mahai Fan Coral; Yellow flights are much more expensive to book outside the country. Dwarf Lionfish; Surgeonfish and Mike booked my flight for me Bannerfish: Red and had someone meet Dwarf Lionfish me on arrival to give me my tickets and drive me to the domestic terminal. Scott Bennett is an underwater photographer and writer based in Toronto,



Canada. For

for me and I made it in the nick

of time! Indonesian domestic



SOURCE: WWW.CIA.GOV

X-ray mag

History In the early 17th century, the Dutch began to colonize Indonesia. From 1942 to 1945, the islands were occupied by Japan. After Japan's surrender in World War II. Indonesia declared its independence, but four more years passed mired by recurring hostilities and intermittent negotiations before the Dutch relinauished its colony. Indonesia is the laraest archipelagic state in the world.

It is home to the world's largest Muslim population. Current issues include: poverty, terrorism, strengthening democracy after 40 years of authoritarian rule, financial reforms, corruption, human rights violations by military and police personnel, and avian influenza. Indonesia reached a historic peace agreement in 2005 with armed separatists in Aceh. It led to democratic elections in December 2006. Indonesia must contintue to confront a low intensity separatist guerilla movement in Papua. Government: republic. Capital: Jakarta

Geography Indonesia is located in Southeastern Asia. It is an archipelago between the Indian Ocean and the Pacific Ocean, which consists of 17,508 islands, of which 6,000 are inhabited, Indo-

nesia straddles the equator. It has a strateaic location alona major sea lanes from the Indian Ocean to the Pacific Ocean. Ter-

rain is mostly coastal lowlands with interior mountains on the larger islands. Lowest point: Indian Ocean, 0 m. Highest point: Puncak Jaya, 5,030 m. Coastline: 54.716 km. Natural hazards: floods occasionally, severe droughts, forest

fires, tsunamis, earthquakes, volcanoes. Enivonmental issues: deforestation; water pollution from sewage and industrial wastes, urban air pollution in, smog from forest fires. Indonesia is party to the following international

environmental agreements: Biodiversity, Climate Change, Climate Change-Kyoto Protocol, Desertification, Endangered Species, Hazardous Wastes, Law of the Sea, Marine Life Conservation, Ozone Layer Protection, Ship Pollution, Tropical Timber 83, Tropical Timber 94, Wetlands

LEFT TO RIGHT THIS PAGE: Girls going to church on Ambon; Town in Ambon; Global map highlighting Indonesia; Indonesia map highlighting Ambon





Sea

Malacca

Thailand

MALAYSIA



Celebes

Economy Indonesia is a vast polyglot nation and has strugaled to overcome the Asian financial crisis. It still struggles with persistent unemployment and poverty. It has inadequate infrastructure, corruption, a weak financial sector, poor investment, and unbalanced resource distribution among regions. The country continues to gradually recover and rebuild after the devastating December 2004 tsunami as well as from an earthauake in central Java in May 2006 that caused damages and losses over \$3 billion. The current administration faces declining oil production, lack of new exploration investment, subsidized domestic fuel straining the budget in 2005, weak monetary policy, a run on the currency, a 126% average fuel price hike, lack-luster growth through mid-2006, heavy increases in rice prices, increase in people under the poverty line. Economic reforms aim to improve the investment climate, infrastructure, and strengthen the financial sector. There has been progress in rebuilding Aceh after the 2004 tsunami. Aceh now shows more economic activity than before the disaster. Unfortunately, Indonesia suffered another tsunami in South Java and major flooding in Jakarta in 2006-7 causing billions of additional

dollars in damages.

SOUTH

CHINA SEA

BRUNE

Climate tropical; hot, humid; highlands are more moderate in climate

Population 245,452,739 (July 2006 est.) Internet users: 16 million (2005). Ethnic aroups: Javanese 45%, Sundanese 14%, Madurese 7.5%, coastal Malays 7.5%, other ethnic groups 26%. Religions: Muslim 88%, Protestant 5%, Roman Catholic 3%, Hindu 2%, Buddhist 1%, other religions 1% (1998)

Currency Indonesian rupiah (IDR). Exchange rates: 1EUR=12,125.85 IDR, 1USD=9,087.04 IDR, 1GBP=17,850.90 IDR, 1AUD=7,354.02 IDR, 1SGD=5,988.11 IDR

Language Bahasa Indonesia is the official language and is a modified form of Malay. Other languages spoken: English, Dutch, local dialects (Javanese is the most common)

Health Be prepared and get your shots before you go to Indonesia. There is a high degree of risk for food or waterborne diseases including bacterial and protozoal diarrhea, hepatitis A and E, and typhoid fever. There is also a risk for vectorborne diseases in some locations.

These diseases include dengue fever, malaria and chikungunya. Bird flue, or highly pathogenic H5N1 avian influenza, has been identified among birds in Indonesia. It poses a very low risk, but check with your doctor before you go.

Decompression Chambers

Philippine

Sea

NORTH

PACIFIC

OCEAN

Ambon - Rumah Sakit Angkatan Laut (RSAL) Halong, Ambon, Tel.62-911-52152 Bali - Sanglah General Hospital, USUP Sanglah Denpasar, Jl. Diponegoro, Denpasar 80114 Bali, Indonesia. tel. 62-361-227911 www.sanglahbalihospital.com Jakarta - Rumah Sakit Angkatan Laut (Navy Hospital) Mintoharjo in Jl. Bendungan Hilir No.17, Central Jakarta tel. 021-5703081

Web sites

Indonesia Tourism

www.indonesia-tourism.com Indonesia Tourism

my-indonesia.info/indexpromo.php Tourism Indonesia

www.tourismindonesia.com

Dive Operators

Maluku Divers

www.unexploredadventures.com =



46 X-RAY MAG: 16: 2007

TRAVEL