



Red gorgonian soft coral with shoal of blue line snapper; Junn Island beach with dive boat; Green sea turtle, Chelonia mydas, Daymaniyat Islands. PREVIOUS PAGE: Desert sand dunes, Wahiba sands dunes, notice little plants do grow here

I went to Oman to look at coral reefs that are regenerating from damage caused by cyclone Gonu in June 2007. Divers are just beginning to learn of the Sultanate of Oman: it's becoming yet another destination to consider. A country with a 1700km coastline extending from the border with the Republic of Yemen in the south to the Strait of Hormuz in the north. Its shores are lapped by three seas—the Arabian Sea, Sea of Oman and the Arabian Gulf all within latitudes where coral reefs are expected. So what are you going to find if you visit?

Reef building corals normally need fairly specific conditions to survive: temperatures 22°C to 29°C, clear water, hard substrate to attach to, and low nutrient water. Then they need maintenance of the right biological diversity. Oman has four distinct areas that allow reef building. Much of its coastline is sand so does

not provide the hard substrate. In the regions which have the hard substrates, it's a country which challenges some of the perceived concepts over the requirements. This, in itself, should make the diving of interest to the scientifically inclined coral biologists, but will be of lesser interest to the ordinary diver who is generally more interested in simply good dives.

In the far north west off the Musandam region in the Strait of Hormuz, most dives seem to be conducted off liveaboard boats, often out of the United Arab Emirates but also out of Daba. The attraction is the rough mountainous coastline with narrow fjord like bays. This area of Oman is separated from the rest of the country by the UAE, which completely surrounds it—an exclave. I've heard that it's enjoyable as a dive trip with at least reasonable coral and good fish life, but haven't visited.

Hundreds of kilometres down the coast is the Daymaniyat-Muscat region with the Daymaniyat Islands my prime site of interest, and Muscat area a





close second. This region is the most popular

destination, which effectively splits into the

The Daymaniyats are tiny, isolated islands, about 20 km off the coast from Al Sawadi, an hour's drive north of the capital city of Muscat. This distance limits boats visiting from the far side of Muscat to exceptionally fine days, and most will use Al Sawadi Beach

Resort or the centres near the closer outskirts of Muscat. The islands are a marine reserve, established in 1996, consisting of a nineisland archipelago with many submerged rock pinnacles.

In the Muscat area coral reefs, a couple of small wrecks and the artificial reef created by the deliberate sinking of the 84m-long, 2991-ton landing craft, wreck

Red tailed or Pakistani butterflyfish, Chaetodon collare; Reef stonefish, Synanceia verrucosa; Masked bannerfish, Heniochus acuminatus

of the Al Munassir, welcome the diver. This is rated second to the Daymaniyat Islands, and normally it should be possible to combine the two on a single week's trip, which I was unable to do as rather strong winds stopped all diving activity during my allocated time for Muscat.

Moving on down the coast, the diving infrastructure simply hasn't yet been well established, though corals are found in the Jazirat Masirah island and surrounding waters. Much further south, around Salalah and Sadah and the Hallaniyat islands, diving sounds possible, but it's almost virgin territory. Salalah is probably the best bet; an airport has recently been opened, and the diving is reported as very good.

There are wrecks in the area, including the "City of Winchester" the first casualty of WWI, a 19th century one and others.

The cooler water during the monsoons is nutrient rich along with temperatures below coral growth normal limits but almost uniquely in the world here it doesn't kill

the coral. Coral here will gain an algae covering for a few months but survive to continue growing after. The diving operators seem few, maybe one at the Salalah Hilton maybe one at the Al Jabal Hotel.

Diving the Daymaniyats

I went out of the expected diving season, January early February, with the primary objective to see the regeneration in corals which was reported as unusual. Some specific shallower reef areas on some of the islands had been scrubbed virtually clean down to bare rock by backwash from the extremely high surge waves generated by cyclone Gonu. Other areas with extensive table corals had many of them ripped from the substrate, washed into piles or broken up. This was evident on beaches all along the coast with a tideline of newly deposited coral debris, particularly from table but also small brain, pillow and fungi corals.

This is a natural phenomenon that must

oceanic influence with the dry North East monsoon winds prevailing November to April, which then reverses with the South West prevailing April to October. These South West monsoon winds bring cold. nutrient rich, waters up from the depths of the Arabian Sea which reaches more than 4000 metres deep. In the south of Oman, corals have adapted to survive both the cool temperatures and algae growth which results. In waters with adequate nutrients, other organisms generally out-compete corals, which is not always happening here. Further north, from Ras Al Hadd to Muscat and even the Daymanivat Islands, the seas are shallower and can warm considerably, sometimes above the normal high temperature for coral growth. The cold upwellings here arrive as intermittent cool packets of water being pumped by surface waves. It's thought this occasional cooling helps to keep the good coral growth, as they do bleach but quickly recover. Even in constant temperatures above those that bleach coral in other regions of the world, corals here may not bleach. Water temperatures in the Daymaniyats can change by ten degrees in an hour.

TOP: Bluespotted Cornetfish Fistuaria commersonii



two sub areas.



COUNTERCLOCKWISE FROM LEFT: Damaged table coral, Acropora valenciennesii, with upward growing regeneration; New growth Acropora table coral polyps; Upturned table coral with regenerating branches

Oman

TABLE CORAL

This table coral looks like it is Acropora clathrata as the branches coalesce to form solid plates. In this species, which is a common one in Oman, branchlets seldom turn upward so giving the flat table appearance. The closely related species Acropora valenciennesii is frequently confused with A. clathrata, but its branches do not fuse being more loosely branched while it will have branches which do turn upward. I'm not a coral taxonomis;, these identifications show some of the difficulties with describing behavioural differences particularly when circumstances are unusual. This observed regeneration response is dramatic, and the sheer quantity makes it noteworthy regardless of species. It's a natural response to an environmental change, which will keep the reef alive and doing well. Coral is reported to cover 70+ percent of available surface, and the reefs are expanding on the Daymaniyat Islands.

cut both by a plankton bloom and stirred sediment. Visually one could see 8 to 12 m at many of the sites, which was reduced from the expected, but photographically the plankton had matured to sizes large enough it might almost be identified in some photographs so ends up in most images. This said, the diving was still very enjoyable.

I managed diving with Roger & Emma Halliday's Al Sawadi Beach Resort dive centre five days out of a possible six, one lost to the wind, but had planned another

five days diving out of Muscat which were blown out. The Daymaniyat Islands have some shallow bays, but most of the diving was on variously contoured walls often progressing along near the bottom regions at 16 to 20 metre depths. Some of these were billed as drift dives possibly having strong currents, but our drift dives ended up at about half a knot or under so just enough to behave fish like with head toward the current and gentle finning to hold position or slightly less finning to slowly drift to see the landscape unfold.

have been happening in this region for thousands of years when the occasional strong cyclone hits every 30 to 60 years. It's one aspect of beach and

land development.

Underwater it was exciting to see how quickly recovery had started. I wasn't doing sampling or measurements, just acting as an inquisitive diver, but the scrubbed rock looked to be gaining a covering of coraline algae, bryozoans and small soft and hard corals.

The surprises came with the table coral, upturned and maybe in a pile, sending new branches up from what had been the undersides. In Hawaii some damaged table corals have

experimentally been turned right side up by divers and cemented back to the substrate either with a quick setting cement-adhesive mix or cement. This seems to work but is a skilled, expensive, labour intensive task okay for a few specimens, but not with the auantities here.

General Diving

Not as surprising was that most reef areas dived appeared to have seen little damage. The wave energy is near the surface and quickly dissipates with depth, also leeward sites are protected. Being out of the best diving season sea conditions were sometimes a bit rough reaching the islands and the visibility was







Prickly alcyonarian soft coral, Dendroephthya sp. TOP: Cuttlefish



Often the proposed dives would start with dropping off the boat over a coral garden, finning a short distance to catch the current and drift to another coral garden to surface. The diving is easy, each site, each island has differences, but sometimes subtle.

The islands offer reef diving somewhat similar to the Red Sea to which it inevitably gets compared. One of the big differences is the lack of crowds. I was out of season, so comparisons are misleading, but on some days my guide/buddy and I were the only two divers in the whole nine-island archipelago, while in peak season I was told there might be a few other dive boats scattered among the islands. It's not crowded!

The coral species diversity isn't as

areat as the Red Sea with about 120 now known, and new ones still being discovered, but you would need to be a coral taxonomist to tell the difference, as all the various types are present. Other invertebrates and fish are both diverse and abundant; lobster, various crabs, urchins, starfish, cuttlefish, turtles, cornetfish, a number of species of eel, trevally, grouper, turkeyfish, stonefish, angelfish, butterflyfish, anemonefish, parrotfish, shoals of snapper, wrasse and more are all here.

Our boat sometimes took snorkelers out with us, either dropping them at a sandy beach on Junn Island where we would all meet for the midday offgassing and packed lunch, or at the destination point of the planned dive. They seemed to enjoy the days.

Again, this was January, The Sultanate of Oman's shores attract great numbers of sea turtles to nest all year round, but particularly a little latter in the year.

The critically endangered Hawksbills turtles (Eretmochelys imbricata), in local Arabic called 'Al Sherfaf', nests particularly on the Daymaniyat Islands, which are consequently closed to boat landing in the months of May-October on conservation grounds. Out of these closed months, exploring the islands' deserted beaches is possible. A traditional dhow was being added to the Al Sawadi stable to make snorkeling more enjoyable and overnight dive trips possible, as it can be used as a floating base for activities when the beaches are closed. The larger dive boat, Noora, was away for a refit, and



the new planned catamaran for diving was at the design stage, so trips were on the smaller *Thimsa* or the soon to be decommissioned Shadiya dive boats.

Diving, I encountered a number of Green turtles while the snorkellers had a Hawsbill turtle investigate them on Junn West, which I missed as I took my time drifting in that direction along the wall and didn't make the distance in my 70-minute dive, too much else to see.

Topside Attractions

A diving trip isn't all diving even if you want it to be. My trip was partly organised by Muscat Dive and

Adventure Centre. We had planned on my also diving out of Muscat for a second week for some wreck dives, but winds prevented this. The air was filled with fine sand, the evening temperatures were cool, the seas rough. Normally, these winds only last for one to a few days, but not for my visit—they lasted for two weeks using up my stay completely. It's these cooler temperatures that make this winter weather high season for land activities. Summers reach 45°C to 50°C inland. Instead, I was able to explore more of the impressive mountains, wadis and desert sands along with Muscat itself.

Culture

Oman's religion, its culture, its personality strikes almost as soon as leaving a resort, some before that, as incredibly warm and friendly. Walking on the street people make eye contact, smile, say hello—yes, in English, though Arabic is the main local language. A handshake, with a light grip, a firm one is seen as aggressive, is often extended and a conversation started. That conversation not trying to sell the tourist trinket of your desires but simple friendly banter.

Oman is not an Anti-Western country; though conservative Islamic, it's tolerant of others and has much

GREEN TURTLE NESTING SITES

The mainland shores all along Oman offer nesting sites for four species of sea turtles and feeding grounds offshore for visiting Leatherback turtles. For loggerhead turtles these are the world's most important nesting sites particularly around Masirah Island where 30,000 come ashore. The Olive Ridley also nest around Masirah Island. The major nesting area for the Green turtles is about 400 km southeast of Muscat along the Ras al Hadd peninsula, not far from the dhow-building port of Sur where they nest year round. Green turtles nest in numbers that exceed any other single location in the Indian Ocean.

Oman

CLOCKWISE FROM LEFT: Green sea turtle, Chelonia mydas; Bedu tribesman exercising racing camels; Green desert plants in wadi east of Ras al Hadd







enjoyed historic ties to Britain. Its civil law is modelled on a mix of Islamic and Western practice, Shari'ah (Islamic) law is used within the family so applies to marriage and inheritance but doesn't seem to dominate outside the family.

Yes, changes are happening here, but it is still conservative even in cities, and more so in smaller villages. To be comfortable away from the dive boat, dress conservatively, i.e. covered up. Normally, I would be in shorts in warm climates. Here, that would, in all likelihood, bring stares if not comments. It's long trousers time.

For woman, loose fitting, non-revealing dress is the order of the day. Long trousers are ideal, or skirts and dresses with a hem below the knee, and a loose fitting sleeved top. A headscarf could be handy at times. Bikinis are okay around the hotel pool, beach or dive boat, but

not in the hotel, certainly not elsewhere.

Most Muslim women still wear the abaya, a full-length black covering. Almost all Omani man wear the dishdasha (ankle length shirt) but not non-Omani, emigrant worker men.

The country doesn't have classes per se, but does have family, monetary and tribal hierarchies. If you know the system, the dishdasha and the men's hat tells a lot about social connections. Both men and women cover the head., Inside the home women can have significant authority. Outside, it is the male, and elder males are dominant. I noticed outside, even young boys have authority over much older girls and may try over adult women.

Women in Oman do have equal legal rights, many work in city offices or with livestock and agriculture in rural communities. In higher education,

there are now more women than men, and women are finding a place in government. But culture dictates the need for women to be back in the family home during the evening with one consequence being they don't take jobs distant to the family. Marriages are normally arranged, preferably to cousins, with consequences that can be seen in villages, and families tend to be large also limiting women's role.

The Omanis number about two million, with an additional half million or so immigrant workers mostly from India or Pakistan in a country about the size of Great Britain, or the state of Utah in the USA. Much of Oman's present wealth is coming from oil but with significant additions from fishing, and agriculture, livestock particularly. The current sultan, His Majesty Sultan Qaboos bin Said, has recognised oil revenue will not



TOP LEFT: Blue hazy mountains above wadi and town of Birkat Al Mawz



60 X-RAY MAG: 33: 2009



Oman

CLOCKWISE FROM FAR LEFT: Inside Mutrah Al Dhalam Souk Muscat; Clothing shop in souk; Dried fish stall in Seeb souk; Main prayer room Sultan Qaboos Grand Mosque in Muscat; Fisherman with the days catch of a reef fish

a meal for two at under US\$6 to \$10, sometimes down to \$2. In the hotels it could be \$20 to \$60 for an evening meal. I wish British fast food was as good, but the choices are a little restaurant, meat slow cooked in an underground clay oven, and in the cafes the Indian

limited. Try the local shuwa in a



go on forever, and he is endeavouring to educate and modernise the country along with looking at

tourism as a new potential income stream. Tourism has been limited by the lack of hotel beds and transport infrastructure. The transport side is being addressed with the road building and new airports, the hotel beds with new, mainly high end, resorts. Traditionally not many Omanis have travelled, even within their own country, so middle ranking hotels are very limited.


Night Out

Going out at night isn't likely to be for a beer. Alcoholic drinks can be found in western oriented hotels and I gather in a few clubs and restaurants in Muscat. The fresh fruit juices make up for this, absolutely excellent, or it is tea, soft drinks or maybe coffee. Getting out of the hotel/

resort complex and mixing with the local population is highly recommended, you will experience more of the real country and eating out will save money compared to hotel fare. It also spreads any spending money to the local economy. What will be noticed is that it is an almost exclusively a male environment, females will be noticed by their absence. Female tourists, well covered, won't have problems. It's local women who will only be seen in limited situations and then chaperoned.

Eating

Most of the time my partner, Jenny, and I went to small local cafes. They are plentiful, almost always the food was good to very good and generally inexpensive (or even cheap). We often had





Oman

opportunities.

With our enforced extra non-diving days more mountain, desert and Muscat exploring was possible.

The mountains and countryside around Nizwa are easily reached from Muscat with a days drive including scenic stops, giving good areas to explore and walk. A 4X4 would get you deeper into some of the impressive narrow mountain valleys but some can be seen from saloon car accessible roads. From Nizwa we headed across vast flat expanses of wadis and desert, on good uncrowded paved roads, to the Wahiba sands to be collected by Reinhold Thaumuller of Desert Discovery in a 4X4 for a night out in the desert. More dune bashing of an even more impressive nature than Al Abyad, a campfire and star filled sky with a cold beer made



paratta wrapped around chicken, and I'll reiterate, try the fresh fruit drinks. We both particularly liked the freshly prepared mango, cost, under \$1, and the mango milk shakes with excellent ice cream. Restaurants do exist servina international foods, mainly in Muscat and hotels but were beyond our finances. The Omani's main meal is midday at least in theory, but the men out on their own in evenings seemed to have reasonable appetites. We joked that maybe the woman's authority at home forced them out to eat in evenings as streets were full till 22:00 to 23:00 (10 to 11 pm) hours without much else to do but eat and play cards.

Exploring the Countryside

Oman is primarily an arid country with a coastal plain backed by mountains and desert interior. Exploring might break into two or three distinct categories: Evenings out, will mainly be to eat, then day and longer trips. Day trips might be most easily done with a tour. We had one organised by Muscat Dive and Adventure taking a 4X4 up into wadi Al Abyad, not

X-RAY MAG: 33: 2009

far from Al Sawadi, first seeing the local small village at the foot of the mountain wadi, then off road up into the valley with its always flowing spring. Continuing from this rugged mountain area to desert sand dunes and the classic dune bashing illustrating that a 4X4 can go places, do things not expected of a vehicle. Dune bashing makes a roller coaster seem rather tame.

Multi-day trips you really will want to rent a car. Oman now has a few thousand kilometres of new world class roads. In the early 1970's they had about 10 km. The paved roads can get you to all the towns, most villages and some areas of mountain or desert but off-road or gravel track is necessary for some more interesting desert and mountain exploring. Due to the wadis and mountains long circuitous routes can be necessary. We hired a small sedan car at a third the cost of a 4X4, but it did have its limits. If you are going to drive, hire it at the airport on arrival for the full stay, a long taxi trip costs a day's hire charge, and driving opens up a lot more



Dune bashing, Wahiba sands. TOP LEFT: Wadi Al Abyad with 4X4 car and spring water. TOP RIGHT: Sand dunes and notice the vegetation



EDITORIAL FEATURES TRAVEL NEWS EQUIPMENT BOOKS SCIENCE & ECOLOGY EDUCATION



THIS PAGE: Views of Sultan Qaboos Grand Mosque in Muscat

Oman


for a pleasant hospitable evening. The countryside is spectacular and worth visiting, but maybe you would want to limit this in summer when even the locals consider it too hot.


Muscat

Muscat, the capital, is a long city stretching something over 70km driving distance along the narrow coastal plain backed and constrained by rugged mountains. The place for larger traditional Arabic market places, the Sougs, modern shopping malls, museums and government departments. All over Oman, in every village even out in isolated desert outposts are mosques but here is the new and superlative Sultan Qaboos Grand Mosque which is impressive in size, architecture and sheer grandeur. The Mutrah soug is the classic one to visit with its gold, food, clothing, souvenirs, and more, arranged in a labyrinth of narrow passageways (we couldn't find out way out it was so large and complex), but it did seem very slightly touristy. The smaller but still large soug near the waterfront of Seeb, on the outskirts of Muscat, almost seemed more interesting with no concession to visiting tourists. Museums eluded us. We tried to find the Natural History Museum, but maps are a bit limited in detail and we drove for ages near but never finding it. Asking locals drew a blank, none knew of it, as so often is the case when the subject is natural history or science.

Environmental Policy

Oman is aware of, and trying to do a lot to conserve both natural habitats and its archaeological history. With the important turtle populations, regulations on disturbing nesting beaches are in place and its illegal to catch them. They do accept visitors want to see





turtles struggling onto beaches, hatchlings leaving nests for the sea. This is often in more isolated areas without tourist accommodation so regulations are also in place trying to control tourist infrastructure development. Theoretically they are doing more for the turtle conservation than other countries, but in practice sometimes the enforcement evidently falls a little short, particularly since cyclone Gonu when so many resources have been involved in reconstruction.

The longer term worry for the marine environment, I think, stems back to the comments on culture, the large family sizes, combined with fishing seen as an economic area to expand. We see how the corals can recover from natural disasters, ones which have been recurring since the reef started. If the conditions are right coral reefs are stable biological communities as can be seen by thousands of years of growth, wrong for them and something else will replace

LEFT TO RIGHT: Sultan Qaboos Grand Mosque in Muscat; Pile of damaged table coral with regenerating branches; Clark's or Yellowtail clownfish, Amphiprion clarkii, in anemone—yes, they are even here; Vase Coral, Turbinaria mesenterina, Daymaniyat Islands

them. To produce more of the "right" conditions Bluezone Watersports has teamed with the British School Muscat to produce an artificial reef structure using clay pots just out of Muscat with the side benefit of introducing young students to marine biology and conservation. Oman is interested in conserving its natural environment but like everywhere else conservation and economics co-minale to an ever changing end.

In the past the local fisherman had their small, slow, boats which probably limited catches. To help the 4,000 plus fisherman economically they have had grants to upgrade outboard motors, new larger boats are being built. Its illegal to catch turtles, but many are accidentally killed by nets or fishing line. The same

protection for turtles doesn't apply to sharks which are caught for local markets nor to reef fish needed to keep reefs in balance. The fish catch is on the increase both for local consumption and export. At the moment the marine environment seems reasonably healthy and stable but the debate on limiting fishing doesn't seem to be happening. Will stability be compromised?

Inland, it was great fun to do the dune bashing, to do the little bit of off road exploring. But, sand dunes and deserts often have very fragile ecosystems. We were visiting in the winter, the dunes and the desert had green shoots aplenty but driving over this, though fun, is unregulated and vehicle tracks are rather frequent. Yes, the dunes move, cover

tracks quickly with the freshly blown sand but the scarce plant life does get damaged, the same with wider desert ecosystems. At least some consideration of this ecosystem needs to come into local thinkina.

Oman offers some good diving and its a spectacular, safe and very friendly country. Tourism here is seen as a long term economically good thing being aimed particularly at the discerning, more independent, visitor not the mass market. The diving could suit any level of experience, the country nearly anyone. Let's hope the economic needs for its growth doesn't outstrip concerns for the environment so both locals and future tourists can enjoy it.



SOURCE: CIA.GOV WORLD FACTBOOK AND CHARLES STIRLING

History Indian Ocean trade has long sustained the inhabitants of the area of Oman. In the late 18th century, the first in a series of friendship treaties with Britain was signed by a newly established sultanate in Muscat. Over time. Oman's dependence on British political and military advisors increased over time, however, it was never a British colony. Qaboos bin Said al-Said succeeded in overthrowing the restrictive rule of his father in 1970: Since then, he has ruled as sultan. The sultan put into place an extensive modernization program, which has opened the country to the outside world while maintaining it historical close ties with the UK. Oman practices a moderate, independent foreign policy, which has sought to preserve good relations with all the countries of the Middle East. Government: monarchy. Legal system: based on English common law and Islamic law with ultimate appeal to the monarch. Capital: Muscat

Geography Oman is located in the Middle East, between Yemen and UAE and borders the Arabian Sea, Gulf of Oman, and Persian Gulf. Coastline: 2,092 km. Terrain: central desert plain wit rugged mountains in the north and south. Lowest point: Arabian Sea Om. Highest point: Jabal Shams 2,980m. Note: Oman

for land activities when temperatures

are warm in the day, cool in evenings. For divina September to December and March to May. Oman is mostly dry desert, being hot and humid along the coast; hot and dry in the interior: with strong southwest summer monsoons from(May to September in the far south. Natural hazards: periodic droughts and summer winds, which frequently

raise large sandstorms and dust storms in the interior.

YEMEN

Economy As a nation, Oman is a middle-income economy heavily dependent on diminishing oil reserves. However, it has sustained high oil prices in recent years, which have helped build Oman's budget, foreign reserves, and trade surpluses. In anticipation of its oil resorces running out, Oman has initiated a development plan focusina on diversification, industrialization, and privatization. An objective of the pland is the reduction of the oil sector's contribution to GDP to 9% by 2020. These projects may be thwarted, however, by lack of natural gas to power them. Private foreign investors, are being sought, especially those in the industriy,

information technology, tourism, and higher educatio. Gas resources, metal manufacturing, petrochemicals, and international transshipment ports are the focus of industrial development.

Environment Oman is experiencing rising soil salinity and beach pollution from oil spills. It also has limited natural fresh water resources. The nation is party to the following agreements: Biodiversity, Climate Change, Climate Change-Kyoto Protocol, Desertification, Hazardous Wastes, Law of the Sea, Marine Dumping, Ozone Layer Protection, Ship Pollution, Whaling

Population 3,418,085 includes 577,293 non-nationals (July 2009 est.) Ethnic groups: Arab, Baluchi, South Asian

Oman Jabal MUSCAT

(Indian, Pakistani. Sri Lankan, Bangladeshi), African. Religions: Ibadhi Muslim 75%, other ethnic groups (including Sunni Muslim, Shia Muslim, and Hindu) 25%. Internet users: 465,000 (2008)

Language Arabic (official), English, Baluchi, Urdu, Indian dialects

Travel Details

RIGHT: Location of

Oman on global map BELOW: Map of

IRAN

Gulf of Oman

Mīnā

Qābūs

Sūr

Maşirah

Arabian

Nizwá

Duam

Musandam M

Persian Gulf

UNITED

ARAB EMIRATES

Thamarīt

SAUDI

ARABIA

We took the new direct Oman Air flight from London Gatwick to Muscat. Other flights often go through Dubai or the many other hubs then on to Muscat. Oman Air: Omanair.aero

Visas Single entry short visits, pay 6 OMR or equivalent on arrival at airport. Caution, some tour operators and visa touts at the airport may try and help while charging double or more.

Health No jabs required. Very safe country. Recompression chamber is available at:

Currency Oman Rial, OMR (£1 = 0.74OMR). Better exchange rates at Muscat airport or at one of the few currency converters—banks not as good, shops and hotels, poor. Exchange on the credit card was okay, but sometimes had problems using it. In smaller towns, credit cards may not be accepted.

Time Zone GMT +4

Hotels Not large numbers to chose from, when diving we stayed at: Al Nahda Resort Alnahdaresort.com About a 20-minute drive to dive centre, but near town of Barka, which could be reached by hotel taxi.

Al Sawadi Beach Resort Alsawadibeach.com

Has the dive centre, but is a little isolated with only a very small local village, but right on the beach.

In Nizwa for visiting mountains: Falaj Daris Falajdarishotel.com Very pleasant small hotel on the outskirts of Nizwa with rooms set round two courtyards each with a swimming pool. Easy drive into town with its fort and souk to visit.

In Wahiba sands for desert: Desert Discovery **Desert-discovery.com** Desert camp with thatched rooms, can only reach by 4X4. They also have a hotel in Al Qabil which can be reached by salon car and acts as collection point for the camp.

In Muscat:

Muscat Diving & Adventure Centre Holiday-in-oman.com Omandiving.com They have hotel/hostel properties used by participants on their various adventure activities. Proved incredibly helpful to organise our activities.

For smaller hotels, see, Oman: The Bradt Travel Guide.

Opening times Thursday afternoon and Friday are traditional weekend closing days, but this is slowly changing to Friday and Saturday. Nearly everythina will be closed between 1:00 - 4:00pm. Banks are open from 8:00am to noon. Shops and businesses are open from 8:00am - 1:00pm, 4:00 - 7:00pm or later.

Oman Government Tourist Office www.omantourism.gov.om

