## North America Pacific Northwest Puget Sound • San Juan Islands • Strait of Juan de Fuca • Vancouver Island • Alaska

The waters of the northern Pacific coast of North America are some of the richest in the world in terms of marine life and natural resources due to a continual influx of nutrients brought by currents that circulate in the region. Divers will find both awe-inspiring and challenging experiences to enjoy here. Wildlife on the large and small scale is abundant top side and below the surface. Great mountains and rivers reach right down to the ocean, so visitors can enjoy

breath-taking scenery and coastal beauty. It is a region that boasts some of of the wildest areas of America as well as several of the most cosmopolitan cities on the continent. While the visibility is more fickle and the water is a bit cooler than most tropical divers can appreciate, those that enjoy a bit of adventure, cold water divers and dry suit divers, will find a wealth of underwater treasures to explore in this region for beginners and advanced divers alike.

### ✓ Pink Anemone✓ Nudibranch eggs

Introduction by Gunild Pak Symes
Photography by Jack Connick, Jon Gross,
and Washington State Tourism
Map courtesy of The Living Earth / Earth Imaging















FROM LEFT TO RIGHT:

■ Orange Starfish

**◄** Lemon Nudibranch

■ Dendronotid Nudibranch

✓ Giant Pacific Octopus✓ Swimming Anemone

UNITED STATES OF AMERICA

Vancouver Island

Strait of Juan de Fuca

Olympic Peninsula

Picking the right dive site at the right time of year and the right time of day with the right dive operator, those of us who are avid underwater photographers can capture some fantastic images on film. The people

North

Pudet

Sound

who live in the Pacific Northwest are friendly and casual, helpful folk. Neighborhood operators, who know the region like the back of their hands because they dive these sights for personal enjoyment weekly, are very happy to help newcomers enjoy the riches of the underwater realm found practically in their backyards.

The complete scope of diving in the Pacific Northwest cannot be covered in one article alone, however, highlights of both well known dive sites and lesser known sites can be provided here for curious dive travellers who are yearning to explore the Wild West.

We start in the Puget Sound, the sea of emerald islands located in the northwest corner of the state of Washington, where the cities of Seattle and Tacoma border the lower and upper sound. Getting the inside scoop from local dive charter operator, Mike Ferguson of Porthole Dive Charters, readers will learn about the numerous places to dive and observe marine life, such as

Orca whales, close to the cities and out among the gentle islands.

We, then, head north to the Strait of Juan de Fuca, Neah Bay and Cape Flattery at the most western point of the contiguous United States where the Makah Nation, the Native American tribe indigenous to the region, make their home. Local diver and member of Marker Buoy Dive Club, the largest dive club in Seattle, Jack Connick, gives us a bird's eye view of the lesser known dive spots in the area.

Continuing northwords, our correspondent, Jon Collins, explores the amazing diving in and around Vancouver Island in British Columbia, Canada, a fascinating place with a complex history that blends European, American and native cultures, nestled in a magestic natural setting.

Finally, we head up to Alaska, where correspondent, Barb Roy, shares her dive adventure in Prince William Sound and points along the

### **Pacific Northwest**

southern Alaskan coast. A land of dramatic extremes, Alaska provides the visitor with a taste of how the planet was in its most pristine state. There, the midnight sun and the Northern Lights are a constant backdrop to the wilderness and remote cities that dot the southern coast of this region, which reaches up into the Arctic circle.

### Puget Sound

For folks in Seattle and Tacoma, the Puget Sound is a neighborhood playground for divers, snorklers, hikers, whale watchers, anglers, kayakers and other outdoor enthusiasts. Because of the nutrient rich currents, the sound is abundant with sea life. Residents in the cities regularly spend time during the work week and weekends enjoying this beautiful area. What follows are a few high points regarding the incredible diving to be found so close to an urban area.



◆ FAR LEFT: Blood Starfish
 ◆ CENTER: Alabaster Nudibranch and Shrimp

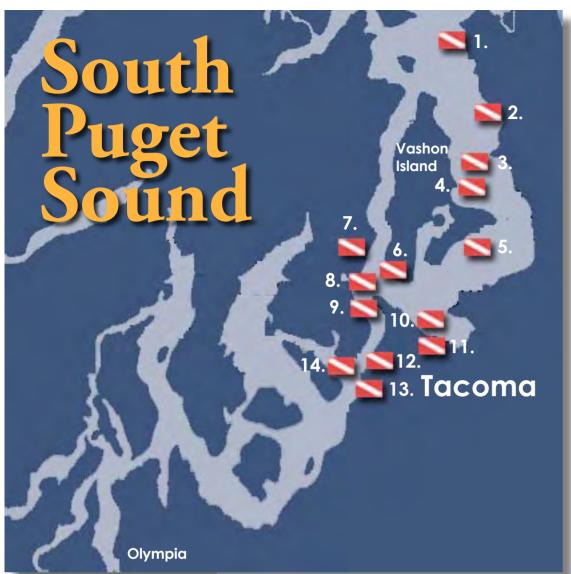
▼ BELOW: Rockfish and soft coral

Two great PNW dive resources include these guides by writers who know the area very well: The Pacific Northwest by Edward Weber and Northwest Boat Dives by Dave Bliss. See

www.amazon.com



X-RAY MAG: 4: 2005 EDITORIAL FEATURES TRAVEL NEWS EQUIPMENT BOOKS SCIENCE & ECOLOGY EDUCATION PROFILES PORTFOLIO CLASSIF



### SOUTH PUGET SOUND:

- 1. Alki Reef
- 2. Seahurst Park
- 3. Three Tree Point
- 4. KVI Tower
- 5. Maury Island Barges
- 6. Dalco Wall
- 7. Sunrise Beach 8. Point Defiance
- 9. Point Defiance, West Wall
- 10.Deadman Wall
- 11.Les Davis Reef 12.Titlow Beach
- 13.Day Island Wall
- 14.Z's Reef
- ► TOP RIGHT: Crimson Anem-

Although the northern end of the Puget Sound is known for several outstanding dive sites, south and central Puget Sound also has a good number of interesting sites with diverse and abundant sea life.

Local divers including Jon Gross and Keith Clements, authors of a comprehensive online guide to over 45 sites in the Puget Sound, The Marine Life Index at seaotter. **com**, dive these areas regularly. They point to Point Defiance as one of the favorites. There is a massive shear wall at this site to explore. However, due to depth and currents, it is considered an advanced dive site. The recom-

### **Pacific Northwest**

mended approach is to dive the West Wall on the flooding tide and then the North Wall in the ebbing tide. The terrain of this site is uneven and full of life. Giant Pacific Octopus, Mosshead Wabonnets and Grunt Sculpins can be found here. Divers can also find Wolf-eel, Striped Sea Perch, Red Irish Lords, Buffalo Sculpins, Brown Rockfish, Ratfish and Painted Greenlinas. Orange Sunflower Stars add brilliant color to the seascape. Point Defiance is a popular fishing spot, so divers should be careful of old fishing sinkers, lures and line lying on the seafloor as well as the boat traffic.

**Shore Dives** 

There are popular shore dives in the southern and central sections of the Puget Sound including Three Tree Point, which holds diverse marine life in a "junk yard" reef and eel grass beds—on rare occasions there may be a six gill shark looming here; Titlow Beach, a good place to check out sea life among pilings; Deadman Wall where you may have a rare encounter with eel-like creatures called Red Brotulas; Seahurst Park, a subtle site that is noted for being a fine place to find various large nudibranchs and sea pens; Les Davis Reef where you can find huge schools of perch; and Sunrise Beach, known for friendly Wolfeels and large-sized Giant Pacific Octopus.

**Edmonds Underwater Park** Edmonds Underwater Park is an

artificial reef developed in the harbor of Edmonds by a few heroic members of the community who took interest in marine conservation and diversity. Edmonds is a quaint little northwestern town of small cafés and boutiques on a gentle slope leaning down to the coast a few miles north of Seattle. It is probably the best-known dive location in the state.

The dive park is located just north of the ferry landing at Edmonds. It offers terrific diving for several reasons. At this site, the depths are shallow and there is an absense of strong currents, the beaches are well kept and scenic, the facilities are very good and include showers, there is easy parking, lots of different places to grab a bite to eat between dives, a wellequipped dive shop nearby called Underwater Sports, and close proximity to Seattle. The marine life here is in unique condition and serves as a testament to how it can bounce back if people give it a chance. The dive park is a favorite for beginning divers as it has a whole lot to see in easy dives. The reef is an extensive organ-


ized hodge-podge of attractions marked by buoys including an old dry dock, wooden boats including a tuaboat "The Triumph", tire collections, concrete blocks, rock piles, wire hoops and other materials. It is also a site with a large number of enormous Lingcod that grow up to 4 or 5 feet long (1-2 m). Other species include Cabezon, Quillback and Copper

Rockfish, Plumose Anemones, Pile Perch, Striped Sea Perch, Shiner Perch, gunnels, Sailfin Sculpines, Rock Soles, some Red Irish Lords.

Ratfish, lots of shrimp, crabs and massive Sunflower Stars.

### Waterman's Wall

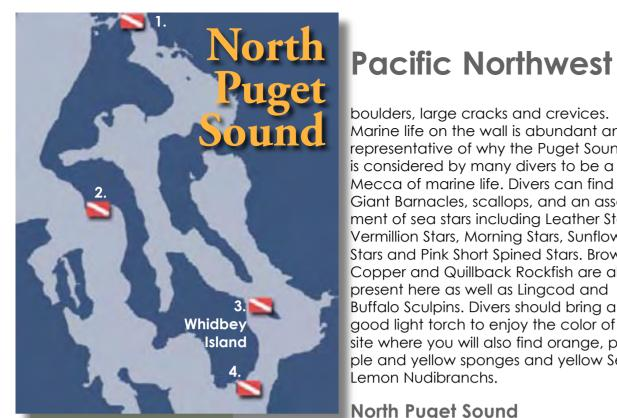
Considered one of the best wall dives in the state, Waterman's wall just south of Bainbridge Island.



### **CENTRAL PUGET SOUND**

- 1. Waterman's Wall
- 2. Orchard Rocks
- 3. Blakely Harbor
- 4. The Boss
- 5. China Wall
- 6. Shanari-la
- 7. Edmonds Underwater Park
- 8. Golden Gardens
- 9. Shilshole Breakwater
- 10. Virginia Mason Hospital (Deco chamber)
- 11.Alki Reef
- 12.West Seattle Trench





### NORTH PUGET SOUND

- 1. Skyline Marina
- 2. Kevstone
- 3. Gedney Island Barges
- 4. Possession Point Fingers
- ► TOP CENTER: Lemon Nudibranch on Purple Encrusting Bryozoan
- ▶ BOTTOM CENTER: Mosshead Warbonnet



▲ Various invertebrates, Puget Sound


boulders, large cracks and crevices. Marine life on the wall is abundant and representative of why the Puget Sound is considered by many divers to be a Mecca of marine life. Divers can find Giant Barnacles, scallops, and an assortment of sea stars including Leather Stars, Vermillion Stars, Morning Stars, Sunflower Stars and Pink Short Spined Stars. Brown, Copper and Quillback Rockfish are also present here as well as Lingcod and Buffalo Sculpins. Divers should bring a good light torch to enjoy the color of this site where you will also find orange, purple and yellow sponges and yellow Sea Lemon Nudibranchs.

### North Puget Sound

There are several spectacular dive sites in the northern end of the Puget Sound. Keystone is an extremely popular site among local divers who crowd there on the weekends. Octopus can be spotted here. Two hours drive north of Seattle

is an inspiring wall dive at Skyline Marina. Experts say that it is a shore dive that provides plenty of subject matter for macro photography as it has a plentiful and colorful array of invertebrate life including Candy-Striped shrimp, Umbrella crabs, Giant barnacles, Crimson anemones, hard corals and sponges.

Divers who know the region say that one of the best dives in the Puget Sound is located at Possession Point Fingers, which can be reached by boat from





Sponges, Puget Sound ▶


Whidbey Island. Considered an advanced dive due to strong currents, the site sports an unique terrain of sheer vertical walls with countless caves sheltering Lingcod, rockfish, Wolf-eel, rather large Giant Pacific Octopus, and a splendid symphony of colorful nudibranchs including Red Nudibranchs, Orange Spotted Nudibranchs, Sea Lemons, White Lined Dironas, Yellow-Edged Cadlinas and Hudson Dorids.

### **Wreck Dives**

Although not a major attraction of the region, there are several wreck dives in the Puget Sound. Large sunken wooden barges can be explored on the northwest side of Gedney Island, a small island situated between Whidbey Island and the mainland. A 70-foot long wooden boat is wrecked at a site called "The Boss" located in Blakely Harbor. A vertical barge and tugboat can be explored at the Shilshole Bay and West Point area. There are also barge wrecks at Seahurst Park and Maury Island.

PETERSON FIELD GUIDES PACIFIC COAST Eschmeyer/Herald/Hammann

> COASTAL FISH IDENTIFICATION BY H. HALL & N. MCDANIEL SPIRAL BOUND PUBLISHER: NEW WORLD PUBLICATIONS
> ISBN: 1878348124



### FIELD GUIDES

PACIFIC COAST FISHES BY ESCHMEYER, HERALD & HAMMANN PAPERBACK: 267 PAGES PUBLISHER: STANFORD UNIVERSITY PRESS ISBN: 0804713855



FISHES OF THE PACIFIC COAST BY GAR GOODSON PAPERBACK: 336 PAGES PUBLISHER: HOUGHTON MIFFLIN SEEN AT \$ 4.95 AT AMAZON.COM



X-RAY MAG: 4:2005 TRAVEL

## Orcas Island Island

- 1. Belle Rocks
- 2. Long Island
- 3. Goose Island
- 4. Eagle Point
- 5. Pile Point
- 6. Bellevue Point
- 7. Skipjack Island
- 8. Parker Reef 9. Puffin Island
- ► Harbour seal, San Juan Islands
- ▶ Breaching killer whale, San Juan Islands

### San Juan Islands

Local divers describe diving the San Juan Islands as an exercise in variety. According to Dareld and Janine Clark who wrote the guide, Diving the San Juans (Evergreen Pacific Publishing), there are over 60 dive spots in the San Juans, many of the more exciting ones accessible only by boat.

Experts describe the strata, which supports plant and ani-

mal life in this area, as a combination of soft mud and sand as well as rocky formations upon which marine ecosystems have evolved. The area teems with life from some of the largest marine mammals, humpback, minke and orca whales, to loveable harbour seals and sea otters, to the tiniest of sea life still

viewable by the naked eve.

Divers will find an abundance of colors and textures among the many species that call the San Juans their home including sponges, barnacles, pectin scallops, tinv orange cup coral named staghorn bryozoa, pink-tipped, white plumed and orange anemones, tiny ostrich plumed hydroids —a close relative to the jellyfish—hairy sea squirts and giant red sea urchins, rockfish, quillback rockfish and kelp greenlings, warty sponges, purple-hinged rock scallops, haunting protrusions of dead **Pacific Northwest** 

man's fingers, banded feather dusters, tiny creeping pedal cucumbers with bright red tentacles, basket stars and tiny black and white brittle stars, brightly colored rose star and vermillion stars, sea cucumbers, red cancer crabs, nudibranchs and a host of other species.

Fish that live in this area include lingcod, cabezon, painted greenPacific electric ray, porpoise and octopus. Bull kelp grows guite large here and sea pens loom up from the depths.

Underwater photographers recommend Goose Island and Skipiack Island. which is a private wildlife refuge, since visibility is often very good between 20-

45 feet (6-15 m). Killer whales have been spot ted at Bellevue Point and Pile Point, which are regular feeding grounds, and Eagle Point where you can

also spot eagles soaring over-



Cormorants, Arctic Loons and Arctic Terns.

Strait of Juan de Fuca If you ask avid Puaet Sound divers, Neah Bay gets the most votes for the best diving in the state. The clarity of water, diversity and abundance of marine life,

for its unique beauty. The sheer

▲ TOP: Aerial view, San Juan Islands ▲ BOTTOM: People dining outside, Dockside Restaurant, San Juans



striped sea perch school-

ina amona cliffs, arunt and sailfin sculpin, spiney dogfish. There are dungeness and red rock crab, Puget Sound king crab, kelp crab and sunflower stars in brilliant shades

ling, black cod and

wolf-eels, brilliant blue

of pink, orange and purple, red sea aherkins, sea pumpkins, vari-colored worms, reddish gum boot or giant chiton, Mosshead Warbonnet,



2. Waadah Island Fingers

3. Tiger Ridge

4. Third Beach Pinnacle

5. Snow Creek Ridge

6. One Mile Beach

7. Sekiu Jetty

8. Wreck of the Diamond Knot

9. Salt Creek State Park (Tongue Point)







topside scenery, challenging currents, thick kelp forests and unique underwater topography add up to an incredible cold water diving experience.

Diving in this area is for experienced advanced divers. This area is exposed to the storms of the Pacific Ocean, which can prevent divers from getting out beyond the Neah Bay breakwater. Locals say the best time to come is summer or early fall when there is more predictable weather. However, it is a good idea to try to avoid the height of the salmon fishing season.

Dive sites in the strait are some of the best kept secrets. Notable sites for their color, diversity of marine life and odd topography due to volcanic formations are Mushroom Rock and Waadah Island Fingers.

At Mushroom Rock, divers spot huge schools of Black Rockfish lounging around in the kelp, large gatherings of krill and shrimp covering the seafloor and plentiful species of seasquirts, nudibranch, and chitons. Giant Pacific Octobups and Puget Sound King Crab can be spotted here as well as Red-Eyed Jellies, various Rockfish and Painted Greenlings. The area is covered with corals, sponges and large kelp forests.

variety of marine life. The canyon walls, which have small caves, deep ledges, some swim-throughs, lots of holes, crevings and erroles make good because

which have small caves, deep ledges, some swim-throughs, lots of holes, crevices and cracks, make good homes for an assortment of marine species including Giant Pacific octopus, Wolfeels, Vermillion Rockfish, rare Yellow-eye Rockfish, hard and soft corals, nudibranchs and various invertebrates.

**Pacific Northwest** 

rents, lots of boat traffic and discarded fishing gear such as stainless downrigger

This spectacular terrain supports a wide

### **Ridge Diving**

cable and monofilament.

Several other dive sites in the Strait and around Neah Bay have unusual rock formations and dramatic topography that make for intriguing dive experiences. Snow Creek Ridge has a 20-30 ft high (6-10 m) rock ridge. Its walls are teaming with huge schools of Blue and Black Rockfish as well as Canary, Quillback, Tiger, Yellowtail, Copper and China rockfish. Sponges, hydrocorals, nudibranchs, snails and numerous anemones create a colorful show.

Sekiu Jetty is another site with strange rock pinnacles, ledges, caves, crevices and thick beds of

kelp. Here, divers can discover that it is not always necessary to go deep to find a symphony of color and a great diversity of sea life. The species that populate this area include Kelp Greenlings, Copper, China, and Quillback Rockfish; volleyballsized Brilliant Red and Purple Sea Urchins; massive and glamorous anemones; as well as hundreds of species of invertebrates that one would be hardpressed to find in the lower Puget Sound.

Other specacular "ridge" dives include Tiger Ridge and Third Beach Pinnacle where the aweinspiring mix of unusual underwater topography and ample marine life make for more examples of the typical Neah Bay diving experience.

There are also several shore dives in the strait including Tongue Point at Salt Creek State Park where you can swim through thick kelp beds and find an explosion of color among Green, Red, and Purple Sea Urchins and large, brightly colored anemones along a rocky bottom; and One Mile Beach, a remote location where there are carpets of purple urchins.

### The Diamond Knot

In 1946, the container ship the Diamond Knot, came down from Alaska with a huge load of canned salmon and rammed another boat in the middle of the channel. While it did not sink immediately, it did finally find a resting place on its side at about 130 ft depth (43 m) as it was towed to shore.

The wreck is now completely covered with marine life including giant pluose anemones, sponges, corals, and a variety of invertebrate life. Divers can also find decorator crab, Sharpnose crab, Ling Cod and the occassional Red Irish Lord.

In addition, there are schools of Black Rockfish, Quillback and Yellowtail Rockfish making their home at this wreck.

SOURCES: Marine Life Index, by Keith Clements & Jon Gross; Diving the San Juans, by Dareld & Janine Clark; Mike Ferguson of Porthole Charters.

### CLOCKWISE FROM TOP LEFT:


- Sunrise on the cliffs, Tongue Point, Salt Creek State Park
- Eye of the Red Irish Lord
- ▲ Seastacks, beach, & tidepools at the Point of Arches on Shi Shi Beach South of Neah Bay
- Bull Kelp



**Waadah Island Fingers** 

Located just north of Neah Bay, the rugged Northwest topography of Waadah Island Fingers makes it an intriguing site to dive, where it is said one can see more marine species in one place than any other dive site in the Pacific Northwest region. Over millenia of being pounded by strong currents, sheer canyons over 20 ft (6 m) deep and up to 40 ft (13 m) wide in some places have been carved out of the rock. The canyons run parallel to each other and extend far out under the surf.

This site is considered an advanced dive due to strong currents and storms. One must be able to handle over 80 ft (36 m) of free descents, over 50 feet (16 m) of free ascents, surge and strong cur-























Pacific Northwest Rhapsody in Red

Text by Gunild Pak Symes Photos by Jack Connick

What wonderfully brilliant red colors one can find in the underwater realm, especially in the Pacific Northwest regions of North America. Why are these marine species so red? How do they get that color? What purpose does it serve? As in many cases in nature, it comes down to simple survival.

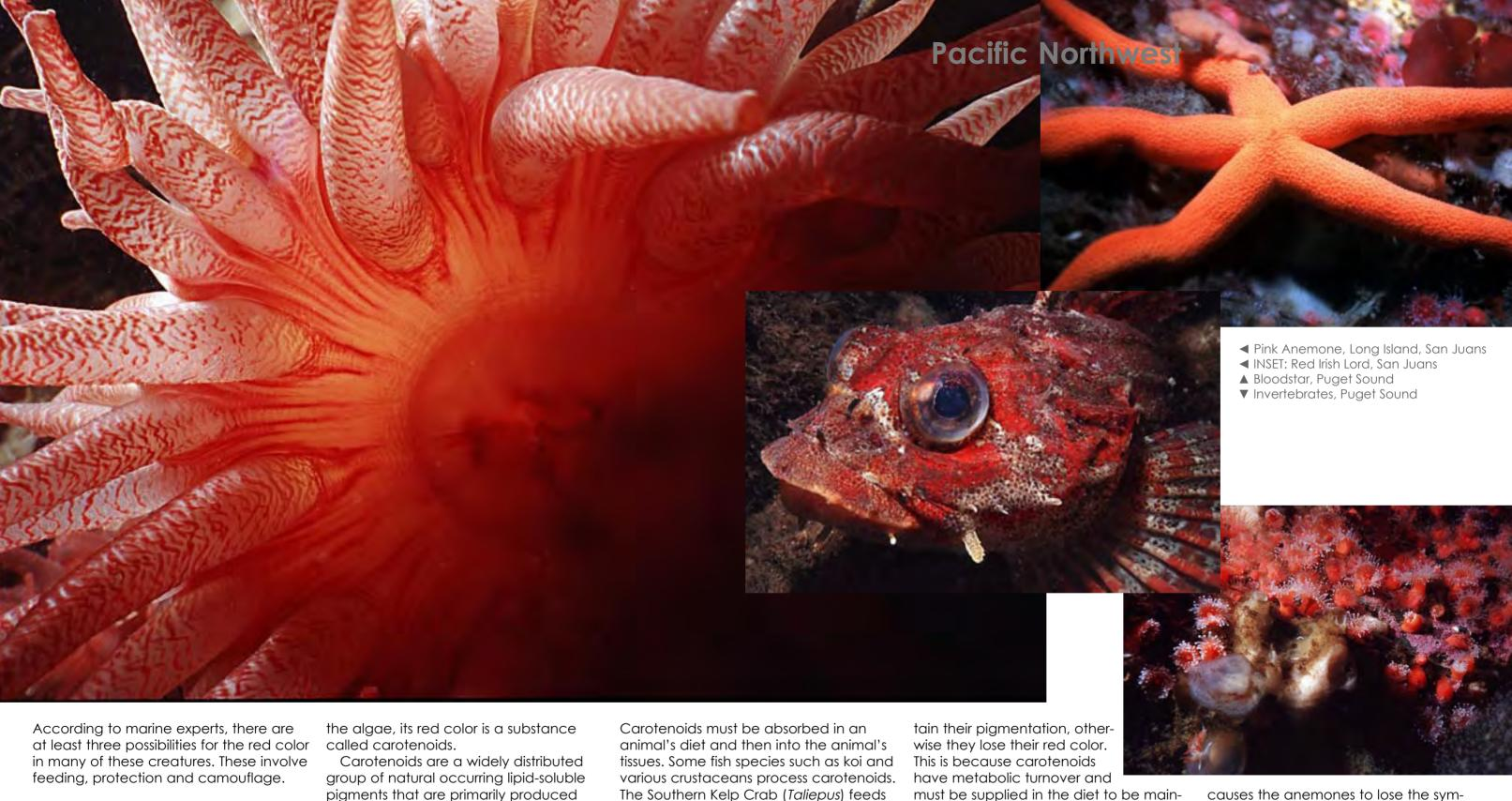






X-RAY MAG: 4:2005





### Food

What creatures eat can dictate how they appear. In the case of the sea anemone Actinia, it relies on algae for its nutrition. Algae comes in various colors including red. What give algae, and hence the anemone that consumes Carotenoids are a widely distributed group of natural occurring lipid-soluble pigments that are primarily produced within algae, plants, and phytoplankton. They are responsible for the brilliant colors found in nature such as yellow, orange, and red colors of fruits, leaves, and aquatic animals. Although many organisms can synthesize carotenoids, they cannot produce them on their own.

Carotenoids must be absorbed in an animal's diet and then into the animal's tissues. Some fish species such as koi and various crustaceans process carotenoids. The Southern Kelp Crab (*Taliepus*) feeds on seaweeds and kelp. It converts the beta-carotene and xanthophylls it ingests into astaxanthin, a form of carotenoid, which is then stored in its exoskeleton, hence the crab appears bright red.

Marine animals must constantly consume a source of carotenoids to main-

must be supplied in the diet to be maintained in the animals. Interiors of underwater caves are covered with invertebrate life including aggregation anemones, hydrocoral and colorful sponges. In some caves, there are also a lot of snowwhite, giant green anemones. It is the absence of sunlight in these caves that

causes the anemones to lose the symbiotic algae that normally gives color to them, and so they return to a white color.

Almost all red algae live in marine habitats, even though some species are found in damp soil or fresh water. Many types of seaweed typically found growing along the North American coasts

26 X-RAY MAG: 4: 2005 EDITORIAL FEATURES TRAVEL NEWS EQUIPMENT BOOKS SCIENCE & ECOLOGY EDUCATION PROFILES PORTFOLIO CLASSIFIE

### **Pacific Northwest**

are red algae. Another species of algae called coralline algae, is an important member of the coral reefs. Its cell walls become hardened with calcium carbonate, thereby producing new material and cementing together other organisms which build the reefs.

Algae require light to synthesize food. Red algae, which is found in warm coastal waters and in water as deep as 260 m (850 ft), has adapted to varied water depths by having different proportions of pigments. Chlorophyll is their primary pigment, which is green. They have a secondary pigment, phycoerythrin, which produces their red color, that can absorb blue light, which penetrates to greater depths underwater than other colors of light. In deep waters, red algae can appear almost black due to the large amount of phycoerythrin, but in the shallows, red algae appears green as there is not enough phycoerythrin to mask the green of the chlorophyll.

### **Protection**

Let's suppose you are a bright red octopus. What emotion do you suppose you are exhibiting? Bright colors such as red and yellow in many marine animals are described by experts as warning coloration. This type of coloration is not intended to camouflage the animal, but to make it stand out. The bright color lets

their predators or neighbors know that they are not to be antagonized. Some creatures are born with bright colors while others, like the octopus, can change colors depending on reactions to a situation.

Intimidation through color is also used when an organsim wants to advertise that it is poisionous. The fire sponge, for instance, displays a bright red. It has toxins in its spicules.

### Camouflage

Creatures that live on the reef have adapted to the reefs environment. One survival scheme used by many animals is

camouflage. If you can't see me, you can't eat me! So, species have evolved to display the colors of their homes, and in the case of many reef fishes and crustaceans such as shrimp, that color is red. Look more closely at red corals and kelp next time you go diving, you may discover that there is more life on that innocent looking sponge than you first thought.

### Properties of water

There is one more factor that plays an important role in the issue of color underwater. George Campbell, an underwater dive instructor and photographer at Deep Six in New Paltz, New York state, said in his guide, *Diving with Deep Six*, that water acts as a selective filter. White light is made up of a spectrum of colors from deep red, to orange, yellow, green, blue and deep violet. As white light passes through a thousand feet (333 m)



yellow are gone from the light after 3 m (10 ft). At 8 m (25 ft), most of the orange is gone. At 11 m (35 ft), most of the yellow is gone. This continues throughout the spectrum until the only color left is violet light, which fades out after several more meters. So, at a depth of 333 m (1000 ft), there would be little or no light at all.

So, if red disappears at depth, does this mean that creatures that are red also

disappear? Is this, yet, another survival tactic perhaps? Be invisible, then nobody will eat you. But how do we know which predators can see red under

water? Perhaps, these red species are banking on a theory that many underwater creatures cannot see color, only light and dark shades. In that case, red, which transforms to grey on the shade scale, would cause an animal to "disappear" in the murky depths where only stong shades (blacks and whites) show up.

Selective filtration in the underwater realm creates

■ Strawberry anemone, Long Island, San Juans LEFT TO RIGHT:

◆ Shrimp and pink anemones, Long Island, San Juans

■ Tube Worms, Puget Sound

conditions that make diving interesting. Taking a photograph at 10 m (30 ft) would result in most objects appearing green, blue, violet, or black. Taking the same photograph with a flash (white light) would reveal surprising colors that could not have been seen by the diver without a visual aid. So, be sure to carry a flashlight with you when you are scuba diving. Even a small light will reveal bril-

liant colors that would have gone unnoticed without a torch! ■

For more information on coloration, visit: www.carotenoidsociety.org www.ucmp.berkeley.edu www.deep-six.com
George Campbell at Deep Six: dsusdive@aol.com





X-RAY MAG: 4: 2005 EDITORIAL FEATURES TRAVEL NEWS EQUIPMENT BOOKS SCIENCE & ECOLOGY EDUCATION PROFILES PORTFOLIO CLASSII



### Right or left-handed?

Most octopuses favor one arm and use combinations of arms in particular orders when handling objects, zoologists at the University of Vienna have discovered. Although all of an octopus' eight arms essentially operate equally, researchers studied eight octopuses and found they tended to use a favorite arm when exploring new nooks or objects. This is the first time the eight-limbed animal has been found to show any preference in choosing which limb to use for a job.

Researchers placed unfamiliar objects into an octopus's tank or presented it with a T-shaped cavity to explore and found each octopus tended to favor front arms to explore and used rear limbs more for locomotion.

They also observed the octopuses used only 49 different combinations of one, two or three limbs from a possible 448 combinations, and they found 92 percent of octopuses use a favored eye, which may dictate which arm is favored, researchers said.

Unlike in humans, the scientists said, right or left handedness was split about 50-50 in the octopuses.

### **Quasi joints**

Theoretically, there are any number of ways an octopus could use its long flexible arms to move an object. But the method they actually use is surprisingly close to how animals with rigid skeletons—including humans—do, scientists say.

When hunting and grabbing dinner, the octopus uses all the flexibility the arm is capable of. But to bring captured prey to its mouth, the octopus turns the arm into a semi-rigid structure that bends to form quasi joints. Just as a human arm has joints at the shoulder, elbow and wrist that allow our arms to bend and rotate, the octopus bends its arm to forming three segments of roughly equal length.

The arms are composed almost entirely of muscle, with no bone or external skeleton—a structure known as a muscular hydrostat. Elephant trunks and tongues are other examples of a muscular hydrostat.

Earlier research funded by the U.S. Navy's Office of Naval Research (ONR) suggests that, to keep the

### Octopus facts

arms from constantly tangling themselves up, each arm has an independent peripheral nervous system and neural circuitry. This allows the brain to essentially give a command—"Arm Four, fetch that tasty crab crawling by"—and have the arm carry out the order without the brain thinking about it again.

This ability is combined with excellent eyesight. Once an octopus spots its prey, it has a remarkable ability to reach out with one of its arms and grab it with one of the suckers that form a double line up each of the octopus's arms.

Some scientists studying octopus arms conclude that they may represent the optimal design for robotic arms.

### The brainy mollusc

Octopuses have intrigued scientists for years, because they have both longand short-term memory, they remember solutions to problems, and they can go on to solve the same or similar problems. They have been known to climb aboard fishing boats and open holds in search of crabs. They can figure out



### The Cephalopods

With more than a 250 species, octopuses are members of an ancient group of animals called cephalopods. The giant Pacific octopus (*Octopus dofleini*) can grow to over 20 feet (6 meters) and weigh more than 100 pounds (45 kilograms). The tiny Californian octopus (*Octopus micropyrsus*), by contrast, is no more than half an inch to an inch (1.3 to 2.5 centimeters) long.

There have been numerous accounts of (and searches for) an as yet unknown species of deep-sea octopus that is believed to grow to over 100 feet (30 meters) across and weigh several tons.

mazes, open jars, and break out of their aquariums in search of food.

These characteristics are usually attributed to "higher animals" such as mammals. The Octupus however is a mollusc, related to snails, clams and mussels. Take a closer look: It has a shell (outer or inner) and siphon •






9001 South 19th Street Tacoma, WA 98466 Office/Reservations: (253)564-5335 Mike Ferguson: cell (253) 405-3462

www.portholedivecharters.com





X-RAY MAG: 4: 2005 EDITORIAL FEATURES TRAVEL NEWS EQUIPMENT BOOKS SCIENCE & ECOLOGY EDUCATION PROFILES PORTFOLIO CLASSIF





FAR RIGHT: Tatoosh Island ▶



Text and photos by Jack Connick

Well, it was a long road trip, but we went out to Neah Bay on Saturday night and went out on The Puffin Adventures charter to try to dive Duncan Rock. We got on the boat after a somewhat less than restful night in a cheap hotel. We got out to the rock right at predicted slack time, in fairly heavy fog and glassy seas, but found a 2-3 knot current that made it less than dive-able. This is one of those very advanced dives, basically a spec of a rock out at the entrance of the straits, that you look at a lot and are able to dive infrequently. We thumbed it and went

over to Tatoosh Island, which has lots of nooks and crannies that are out of the current.

There was a fair amount of surge, and not very good viz, sort of milky water, but cool rocks, kelp, passageways, swim-thoughs and tunnels. Lots of rockfish, invertebrates and color. Not very deep — 60-70 feet max (20-23 meters). I did shoot some photos of some of the huge beautiful dahlia anemones, etc.



29 X-RAY MAG : 4 : 2005 EDITORIAL FEATURES TRAVEL NEWS EQUIPMENT BOOKS SCIENCE & ECOLOGY EDUCATION PROFILES PORTFOLIO CLASSIF



Hole-in-the-Wall, Tatoosh Island ▲ Dendrobum Anemone ▶ Tunicates ▶



### Hole-in-the-Wall

We went over to a little nook called Hole-in-the-Wall for our surface interval. After changing tanks and resting a bit out of the swell, we went back over to another corner of Tatoosh Island and dove there.

The viz was better, but not great. There was a couple of long, somewhat deep cuts that we followed and enjoyed swimming about and taking pictures. There was a whole school of black rockfish that we don't see often and one rather large ling cod that was acting territorial — wished I'd had a speargun to make lunch out of him! At the end of the dive, I had some problems with my inflator leaking and had to make a somewhat





### travel

### Neah Bay



quick, but not an emergency assent.

The boat was on the other side of the rock that was covered in rather large fun seals and huge Stellar sea lions. They were looking at us as intruders and as they are easily 400 pounds (90 kg) or more, I blasted them with my DiveAlert horn to scare them away. About then the boat came around the corner with Steve (the captain, and a bit of a hothead) yelling at us to get on quickly. All was well, and we motored back to Neah Bay in patchy fog and bright sun. Near Wahah Island, on the outside of Neah Bay, we saw a fairly large grey whale feeding on the krill that had been part of our visibility problem.

We later hiked up to Cape Flattery and enjoyed the view of the rocks and then very heavy fog. Then another long, but scenic, drive home.

### Dive notes

The dives we went on were advanced in a fair amount of tidal surge. Duncan Rock is very advanced. If you are an out-of-town diver, I wouldn't attempt it. Cold water experience in drysuits and poor conditions is recommended.

Author and photographer Jack Connick is a Seattle-based graphic designer who develops highly-crafted and creative graphic communications. www.deepics.com



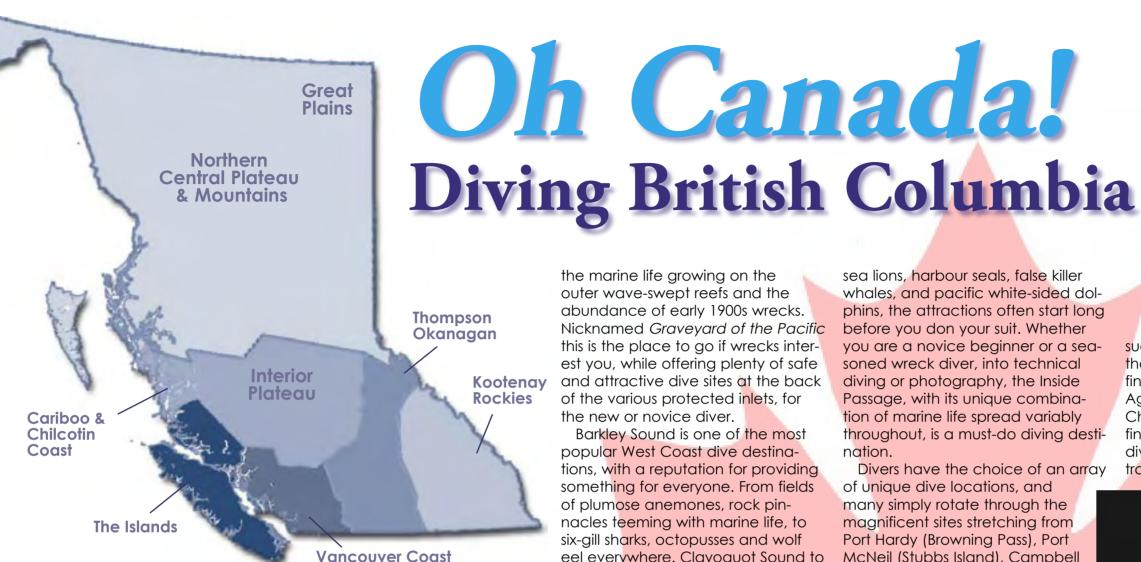
- Neah Bay
- Black Cod fish
- Jelly fish
- ▼ Stellar sea lions







31 X-RAY MAG: 4: 2005 EDITORIAL FEATURES TRAVEL NEWS EQUIPMENT BOOKS SCIENCE & ECOLOGY EDUCATION PROFILES PORTFOLIO CLASSIF



Stretching from Washington state in the south to Alaska in the north, the 29,000 kilometres (17,000 miles) of British Columbia's tangled coastline provides a wide range of accessible and exciting dive sites for the novice and experienced diver.

Also known as the Emerald Sea these waters owe their name to the abundance of microscopic plants which form the basis of the entire food chain, supporting a vast number of species of animals. Variations in topography from the weather-beaten outer coasts with the dense kelp forests and the narrow tidal passages with the surging currents, to the steepwalled fjords with deep still waters sheltered inner coasts, make a wide range of habitats.

& Mountains

Shaped by the relentless pounding surf, the rugged West Coast of Vancouver Island offers a wide diversity of diving experiences.

The coastline between Bamfield and Port Renfrew is known for both the colour and diversity of

the marine life growing on the outer wave-swept reefs and the abundance of early 1900s wrecks. Nicknamed Gravevard of the Pacific this is the place to go if wrecks interest you, while offering plenty of safe and attractive dive sites at the back of the various protected inlets, for the new or novice diver.

Barkley Sound is one of the most popular West Coast dive destinations, with a reputation for providing something for everyone. From fields of plumose anemones, rock pinnacles teeming with marine life, to six-gill sharks, octopusses and wolf eel everywhere. Clayoquot Sound to the north is noted for its inland waterways with fields of sea pens flourishing in places with sandy bottoms. Tofino, near Ucluelet, is the access point for exploring Clayoquot Sound. Nootka, where Captain Cook landed in 1788, and Kyugout Sounds are remote areas further north which are best explored by liveaboard charter vessels. Diving services are available at Port Alberni, Bamfield or Ucluelet.

### The inside passage from

Victoria to Port Hardy has both varied and protected waters, and provides countless dive sites that can be dived all year, and has something to offer for all levels of experience The nutrient-rich waters from Indian Arm to Powell River, off the southern coast of British Columbia, boast an "aquarium" unrivaled throughout the world! Frequented by killer whales,

sea lions, harbour seals, false killer whales, and pacific white-sided dolphins, the attractions often start long before you don your suit. Whether you are a novice beginner or a seasoned wreck diver, into technical diving or photography, the Inside Passage, with its unique combination of marine life spread variably throughout, is a must-do diving desti-

Divers have the choice of an array of unique dive locations, and many simply rotate through the magnificent sites stretching from Port Hardy (Browning Pass), Port McNeil (Stubbs Island), Campbell River (Discovery Pass), Hornby Island, Sunshine Coast, Nanaimo/ Gulf Islands and Howe Sound in the south

### The Sunshine Coast

The aptly named Sunshine coast, which is just a short ferry ride across from Vancouver, boasts an exceptional visibility which in winter will exceed 30m /100 ft. This is, in part, attributed to the absence of any major freshwater inflow which carries silt, and the huge exchange of water without current. Which could be why the late Jacques Cousteau made a point of visiting the Sunshine Coast to investigate its octopusses and wolf eels.

Here, we also find some of the only hard coral found in temperate waters. Vertical drop-offs,

such as those we find at Agamemnon Channel and Fearney Bluffs, provide fine opportunities to do extended dives in protected waters. A contrasting experience is offered at



A diver experiences a close encounter with a wolf-eel



X-RAY MAG: 4:2005 EDITORIAL FEATURES TRAVEL



### 1 Port Hardy 2 Port McNeill

- 3 Telegraph Cove 4 Quadra Island

- 8 Hornby Island
- 9 Parksville
- 11 Lantzville
- 13 Gabriola Island

- 5 Campbell River 6 Courtenay 7 Union Bay
- 10 Port Alberni
- 12 Nanaimo
- 14 Ladvsmith
- 15 Chemainus

- 16 Duncan
- 17 Cobble Hill 18 Shawnigan Lake
- 19 Galiano Island
- 20 Mayne Island
- 21 Sidney Area 22 Brentwood Bay
- 23 Victoria
- 24 Sooke 25 Bamfield
- 26 Ucluelet
- 27 Tolfino 28 Tahsis
- 29 7eballos

30 Greater Vancouver

Skookumchuk Rapids – the second fastest tidal rapids in North America harbouring spectacular sea life. The destroyer HMCS Chaudiere was scuttled here in 1992 to create an artificial reef.

### South Vancouver Island

has too many great sites to mention, but one of the most well known areas around Victoria is Race Rocks, only minutes away by boat from downtown Victoria. It is a spectacular area above and below the water, and with good chances of diving with sea lions. Close by is the Saanich Inlet, which is a great site

### Diving BC

to see six-aill sharks and it is without strong currents. The large boulders on the steep rocky underwater slopes also make ideal homes for octopusses and wolf eels, two favourite subjects for scuba enthusiasts. A short boat ride from Sidney

you will find the artificial reefs HMCS MacKenzie and the G.B. Church.

**Howe Sound** is a favorite dive destination for both visitors and locals, and is host to two shore-access marine protected areas – Whytecliff Park and Porteau Cove Provincial Park. These two parks are arguably the most popular dive sites in the province. Many ships and vessels have been scuttled over the past years to cre-

ate awe-inspiring artificial reefs and steep drop-offs provide the perfect environment to explore underwater walls However, visibility can be an issue, as much of the bottom of Howe Sound is covered in a thick silt.

LEIF-GÖRAN HJELM - WWW.AQUA-BILDER.NU



**Hornby Island** The waters around Hornby Island are full of a rich variety of marine life. In any season, you can encounter Giant Pacific octopusses, wolf eels, harbour seals, large lingcod and rock fish, colourful anemones and nudibranchs. Good visibility and gentle currents make the Hornby Island area easy to dive. Drift dives, wall dives, deep dives, and sculpted sandstone reefs are all part of the underwater terrain. Hornby is also well known for its excellent 'big animal' dives. Six-aill sharks are probably the best-known reason to dive Hornby. Swimming beside a six-aill is an experience of a lifetime! During the winter, Stellar's and California sea lions congregate near Hornby to feed on migrating herring. They are curious and love to interact with divers.

In Northern Vancouver **Island** just the topside scenery is enough to leave you breathless. Wild, untouched and with the blue mountains as a backdrop, and with a deep tranquility is that is all but enhanced by the blows of the passing whales. These more northern waters are cooler and more oxygen-rich, which means more life, producing an extraordinary array of invertebrates and a multitude of fish. Rumour has it, that up to 13 species of nudibranch have been seen on a single dive. Giant Pacific octopuses and wolf eels are abundant and many organisms often exceed the sizes stated in field guides. From the concentration of dives in the Broughton and Blackfish Archipelagos, to the gardens of the West Coast, to the expanses of life around Port



- Vancouver Island is like walking in beautiful gardens with flowers
- ◆ Also a macrohotographer's paradise God's Pocket Resort in Northern Vancouver Island







### Diving BC

Hardy and Browning Pass and the magic that is Haida Gwaii – these seemingly infinite stretches of coastline offer equally endless dive opportunities.


**The interior** is maybe not something that naturally springs to mind when it comes to scuba diving, but the interior of British Colombia actually boasts a number of historic wrecks, underwater cave systems, ice diving, current dives and large marine life. Adams Lake offers cave systems and walls of peculiar limestone formations that begin high on the mountainside and continuing underwater, to include chimneys large enough for a diver to ascend through.

Around the turn of the past century more than

80 side- and stern-wheelers steamed around the extensive lake system leaving numerous wrecks to dive, including the S.S. Whitesmith and the M.V. Lady Rose in Shuswap Lake, several wrecks in the Kootenays and numerous other small craft including houseboats, barges and tugboats. And not to forget a 1920's Chevrolet towing five sleighs full of in mail in Shuswap lake. In Pavillion Lake,

the beautiful crystalline turquoise water acts as a catalyst for the development of fresh water stromatolites, structures formed from fossilized remains of microorganisms in various shapes and sizes. The stromatolites are currently being studied by scientists. As the lake is extremely sensitive to human interaction the Underwater Council of BC is applying to have Pavillion Lake recognized as a protected area. It is recommended that you contact a local scuba shop for information and assistance in diving this site.

Other unique dives include the world famous Adams River Sockeye run which takes place in the fall. Hundreds of thousands of sockeye salmon form a virtual wall of fish and is an amazing sight.



### Select™ Series

### TURN A STOCK DUI DRYSUIT INTO YOUR DRYSUIT

Many divers fit perfectly into a stock DUI drysuit, but prefer their own colors. Now the Select Series lets you take a stock size DUI drysuit and select your own colors, choose the boot style and size you want, and get your choice of latex or neoprene seals. Visit your DUI retailer or our website to see all the unique color options and accessories available.

Available for DUI dryseit models TLS350, CL\* 450, FL\* 50/50, CF200\*, CF200<sup>50</sup> and 30/30 Latitude



Text by Michael Symes

The current issue of Xray-mag has as a theme the western seaboard of the USA, including Alaska. This coastal area is part of what is known as the Ring of Fire, an arc of volcanos and oceanic trenches partly encircling the Pacific Basin, forming a zone of frequent earthquakes and volcanic eruptions. This activity naturally has a large effect on the marine-biological diversity of the region.

It will be seen from the map that the Ring of Fire stretches from New Zealand, along the eastern edge of Asia, north across the Aleutian Islands of Alaska, and south along the coast of North and South America. It is composed of over 75% of the world's active and dormant volcanos. More than half of the world's approximately 1500 active volcanos above sea level are part of the ring. And about ten percent of these are located in the United States.

This huge ring of volcanic and seismic activity was noticed and described long before the invention of the plate tectonics theory. It is now known that the Ring of Fire is located at the borders of the Pacific plate and other tectonic plates.

### TECTONIC PLATES

Tectonic plates are like giant rafts of rock floating on the earth's hot, soft mantle. These massive rigid plates are about 80 km thick, but change size and position over time, moving at speeds of between 1 cm and 10 cm every year. As the plates move, intense geologic activity occurs at the plate edges, where one of three things may occur; the plates may be moving away from each other, leaving space for the creation of new ocean floor; the plates may be moving towards each other, causing one to submerge beneath the other; or the boundaries of the plates may slide past each other without much disturbance to either plate.

There are 7 major plates and 8 minor plates, named according to where they are positioned on the earth's surface. For example, we have the Nazca plate which is colliding with

the South American plate to form the Andes and the volcanos Cotopaxi and Azul. The major plate covering the Pacific ocean area is called, not surprisingly, the Pacific plate.

Around the Ring of Fire, the Pacific plate is colliding with and sliding underneath other plates. This process is known as subduction, and the volcanically and seismically active area nearby is known as a subduction zone. There is a tremendous amount of energy created by these plates and they easily melt rock into magma, which rises to the surface as lava and forms the volcanos of the Ring of Fire.

Between Northern California and British Columbia, the Pacific plate,



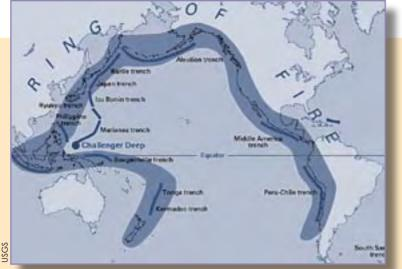
X-RAY MAG: 4: 2005 EDITORIAL FEATURES TRAVEL NEWS EQUIPMENT BOOKS SCIENCE & ECOLOGY EDUCATION PROFILES PORTFOLIO CLASSIF

the Juan de Fuca plate, and the Gorda tectonic plate have built the Cascades and Mount Saint Helens, which erupted in 1980. Alaska's Aleutian Islands are growing as the Pacific plate hits the North American plate. The deep Aleutian Trench, with a maximum depth of 7679 m, has been created at the subduction zone here.

### SAN ANDREAS FAULT

Although plates may slide past one another in opposite directions without much disturbance to either plate some may cause major earthquakes, affecting thousands of people. This is the case with the infamous Californian San Andreas fault, where the Pacific and North American plates interact, whose shift caused the enormous earthquake in San Fransisco in 1906.

EARTHQUAKE IN SAN FANCISCO On April 18, 1906, shortly after 05:00,




a great earthquake struck San
Francisco and a long narrow band
of towns, villages, and countryside to
the northwest and southeast. Many
buildings were wrecked, hundreds
of people were killed, and electric
power lines and gas mains were broken. The ground had broken apart
for more than 400 km along the San
Andreas fault. The country on the
east side of the fault had moved
southward relative to the country
on the west side of the fault. The
greatest displacement had been
7 m about 50 km northwest of San

Francisco. As the plates never stop moving there is a fearful expectancy that a new major earthquake will occur in the near future.

### **TSUNAMIS**

It is the earthquakes occuring in the more intensely inhabited land areas that generally cause the greatest devastation, like that in San Francisco. However, when there is an earth-

quake under the sea, one side of the ocean floor can suddenly drop downwards, beneath the top edge of the subducting plate. The resulting vertical fault will then generate a tsunami. The movements of the plates usually allow little warning for those at risk in coastal areas. One warning of a tsunami is that there is a rush of water away from the coastline, but this predictor may mean the forthcoming seismic wave is only minutes away.



Marine images for editorial, commercial, scientific, and fine art use

web: www.jongrossphotography.com email: images@jongrossphotography.com

phone: 206-782-5864





X-RAY MAG: 4: 2005 EDITORIAL FEATURES TRAVEL NEWS EQUIPMENT BOOKS SCIENCE & ECOLOGY EDUCATION PROFILES PORTFOLIO CLASSIF



### Vancouver Island

Text and photos by John Collins

The vast Pacific defines our water planet, when viewed from space. An seemingly endless blue mass, it covers half of spaceship Earth. In doing so, all of the ocean habitats are contained within it. Of its temperate waters, those along the western seaboard of North America have the greatest diversity and sheer mass of ocean life.



Without the warming effect of the Gulf Stream, these waters are colder than comparable latitudes in Europe – a chilly five degrees Celcius in winter. The cold is invigorating, not just to the intrepid diver, but to the life in these rich seas. It brings oxygen and nutrients from the deep ocean that are distributed by upwelling currents and tidal streams along the coasts, from Alaska to California, Vancouver Island, off Canada's British Columbia is bathed by particularly lush seas. In

▲ ABOVE: Red Anemone

CLOCKWISE FROM TOP LEFT:

- ▲ Vancouver Island
- ► Lighthouse on Vancouver Island
- ► Sculpin portrait







### Vancouver Island

early summer, as the plankton growth explodes, the sheer quantity of life is staggering. Thanks to modern diving equipment and dry-suits, diving here is especially rewarding.

I made the journey to Vancouver in early June, when this action was at its peak. Joining a live-aboard boat, the Nautilus Explorer, we were going to circumnavigate the island, diving as we went. It would take eleven days. As we steamed north from Vancouver city, the quiet wildness of the island was a welcome contrast to the hustle of city life. The steep, forest-covered


coast tumbles quickly to depth beneath the surface. I inhaled the rich aroma of the cedars, preparing for the first dive in the fjord-like waters off Andersen Island. In the first few meters, the water was a dense emerald green. A single liter of this planktonic soup contains millions of tiny plants and animals. Suddenly, at depth, the curtains part and a darkened landscape emerged. Walls of cloud sponges, bright yellow, appear in the dive lights. A community of busy fish life

moved among its folds and shadows, feeding and sheltering. The cold can make these dives short however, without the right equipment.

Advances in scuba gear have brought about great changes in how we can visit even the coldest waters. The Rebreather, a forerunner to the popular aqualung, has made a comeback in modern times. By re-using the diver's breathing gas, dive times can be greatly extended. The exhaled breath is scrubbed of carbon dioxide with soda lime – a process that generates heat.

- ▲ Plumose anemones
- ▲ Lost rifle, Tahsis, Vancouver Island
- ▲ Wreck of the Vanlene of Austin Island
- Detail of anemone





Vancouver Island

▲ Sun star, Solaster stimpsoni

■ Mug-shot of friendly Wolf-eel, Anarrhichthys ocellatus

The enriched gas is thus warmed and prevents heat loss through the lungs. This comfort, along with that from modern insulating fabrics and electrically-heated vests worn under the dry-suit, allows dives of an hour or more in cold water. My lips and face were starting to feel the chill after that first dive, as I spun around at the surface to look for the boat. A rising full moon had just appeared in the twilight sky, sending pastel reflections along the water's surface. The cold was forgotten, among anticipation of further exploration in these special waters.

Much of the cliff hanging anemones and other plankton feeders are similar to those seen in northern European waters.

It's the size of everything that is different. Flower-like anemones go from blossoms to bushes, dahlias to dinner plates. Their size causes them to hang limp from the rock faces, the super-rich plankton giving everything a steroid boost. It is most noticeable in areas of strong tides, as billions of liters of water are channeled through the narrows and islets twice daily. The dive sites at the northern end of the island are best known for these forests of invertebrate life. The corallike filter feeders blanket every surface and whole walls are color-washed red and white. The diffuse light, having penetrated the plankton layer is soft and subtle giving the large white anemones

EDITORIAL FEATURES TRAVEL X-RAY MAG: 4:2005

### travel



- ▲ Detail of totem pole
- ▶ A gift from Spain, 1957, this stained glass window marks the reunion in 1792 of the Spanish captains Quadra and Vancouver who led exploratory and diplomatic expeditions to the Vancouver Island area

a glow. It immediately feels black and white to my photographic eye and I turn off flashguns and torches to savor the moment

**Port Hardy** The best-known area on this north eastern part of Vancouver Island is that around Port Hardy. Here, sites such as Dillon Rock and Browning Pass are probably the most sought-after dives along British Columbia's 29,000 km coastline. Diving these remarkable walls of soft coral, the blanket of color goes from unbroken red to dazzling white. Every possible space is taken in this thriving metropolis of sea life. Residents such as the shy, giant Pacific octopus and inquisitive wolf eels bring a big animal experience unlike any other. When we were forced to stay in this area longer than planned, due to bad

weather, nobody tired of these fantastic dives.

Eventually we round Cape
Scott on the northern tip of the
island and enter the greater
Pacific. We are greeted with
large swells, after several days of rough
weather. This wild coast endures harsh
winters, however, evidenced by the
lack of any visible settlements. An
experimental drilling platform witnessed
the severity of the winter storms here,
and measured one wave at 35 meters
high.

### The First Nations

The name 'raincoast' is apt. The native peoples here enjoyed the bounty of the sea in summer, but wisely moved inland for winter. The First Nations heritage in this area is fascinating.




- ▲ Aerial view of the coast of Vancouver Island
- ▶ View from the plane as it banks over the sound of Vancouver

Vancouver Island

► The live-aboard ship, Nautilus Explorer







In Nootka Sound, the now quiet village of Yuquot, named Friendly Cove by Captain Cook, was the scene of first contact with Europeans. The Spanish had made previous trips to the area but did not go ashore. So it was not until Cook landed in 1778 that the land was claimed under England's flag. At this time Captain Cook and Chief Maquinna had the famous first encounter between the Europeans and the First Nations people. The Spanish Government still considers Friendly Cove part of their history, and in 1957, Spain donated two stained glass windows for the church on Nootka Island in Nootka Sound.

### **Kelp Forests**

Underwater, the seaward sides of the rocks and cliffs are bare. The constant Pacific surge gives fledgling kelp little chance. Only in the shelter of bays does it get a chance to flourish into the famous kelp forests seen along this Pacific coast. An early morning dive in

Kuyquot sound is a delightful submersion into this mesmerizing world. These forests of giant kelp seen on California's offshore islands are familiar from television documentaries. Here in Vancouver, the kelp is shallower – in 10-20 m depth. The fronds sway gently, caressed by the soft morning light. The gas-filled floats

form endless patterns in the clear water. It is one of the most peaceful and endearing diving experiences I have enjoyed.

### Wrecks and sea-lions

As we move further south towards Victoria, the weather is warmer and the sea bright and clear. The diving continues to be diverse and fresh every time – from the 1972 wreck of the Vanlene in Barkley

- ▲ TOP THREE IMAGES: Close-up details of a variety of anemones
- ► FAR RIGHT: Vermillion seastar, Mediaster aequalis
- ▼ BELOW: Giant barnacle, Balanus nubilus





# travel ▲ An underwater photographer passes

through an archway of sea kelp ◆ Close-up portrait of a Kelp Greenling



▲ Stellar sea-lions nuzzle one another on the rocks

### Sound to the aptly-named Race Rocks in the Strait of Juan de Fuca. Like the sites of Port Hardy in the north, these sites must be dived on a slack tide. Approaching in the dive skiff, the loud barks of Stellar sea-lions protest our arrival. Once in the water, however, the younger, curious sea-lions cannot resist checking out the divers. I find myself shooting some beautiful red-bodied sea anemones, only to feel a tug at my fin. Large black eyes plead to me for play instead of photography, but we humans are a poor match for these agile

### Vancouver Island

Entering Victoria harbor signals the end of our circumnavigation, as this is the final stop before our return to Vancouver city. It has been a superb trip, carefully planned and organized by Captain Mike Lever and the crew of the Nautilus Explorer (www.nautilusexplorer.com). The only question in my mind on this final day is, when can I get back here and go north to Alaska? ■

To order prints of images from this story directly from the photographer, contact: info@johncollinskinsale.com



- ▲ INSET: Underwater photographer and dive writer, John Collins

▲ The vibrant city of Vancouver

### fact file Vancouver Island **British Columbia**

Canada

**History** Canada is a country of rich natural resources and vast distances. In 1867, Canada became a self-governing territory while retaining its relationship with the British crown. The country has developed economically and technologically in parallel with its southen neighbor along an unfortified border, the United States. After a decade of budget cuts, the country's greatest political issues are improving education and health care services. Recently, the issue of reconciling Quebec's francophone heritage with the rest of the country's population which is anglophone, has receded after a referendum held by the Quebec government failed to pass in 1995. Government: confederation with parliamentary democracy.

X-ray mag

Geography Located on the northern half of the North American continent, Canada is bordered by three oceans: the North Atlantic Ocean on the east and the North Pacific Ocean on the west, as well as the Artic Ocean to the north. After Russia, Canada is the second largest country in the world. It has a strategic position between Russia and the US on the north polar route; about 90% of Canadian are concentrated in the area within 160 km of the border with the US. Terrain: wide plains with mountains in the west and lowlands in the southeast; Natural resources: iron ore, nickel, zinc, copper, gold, lead, molybdenum, potash, diamonds, silver, fish, timber, wildlife, coal, petroleum, natural gas, hydropower; Natural hazards: continuous permafrost in north is a serious obstacle to development; as a result of the mixing of air masses from the Arctic. Pacific, and North American interior, cyclonic storms form east of the Rocky Mountains and produce most of the country's rain and snow east of the mountains.



**Economy** Canada closely resembles the US in its market-oriented economic system, pattern of production, and high living standards. It is an affluent, high-tech industrial society. Agriculture: wheat, barley, oilseed, tobacco, fruits, vegetables: dairy products: forest products: fish: Industries: transportation equipment, chemicals, processed and unprocessed minerals, food products; wood and paper products; fish products, petroleum and natural gas.

**Climate** varies from temperate in the south to subarctic and arctic in the north

**Population** 32,507,874 (July 2004 est.) Ethnicity: British Isles origin 28%, French origin 23%, other European 15%, Amerindian 2%, other, mostly Asian, African, Arab 6%, mixed background 26%; Religions: Roman Catholic 46%, Protestant 36%, other 18%



rate: 1 CAD = \$ .82 USD / € .63 EURO

Language English 59.3% (official), French 23.2% (official), other 17.5%

### Web sites

Vancouver Island Tourism

### www.islands.bc.ca

Vancouver Island & Victoria BC Tourism Travel Guide

### www.vancouverisland.com Diving Vancouver Island

www.bcdiving.com

### **Dive Operators**

British Columbia Dive Guide

### www.bcdiveguide.com

Dive charter operators and dive re Columbia

dive.bc.ca/links/charters.html

### **Deco Chamber**

Vancouver Coastal Health 10th Floor, 601 West Broadway Vancouver, BC, V5Z 4C2 Information Line: 1.866.884.0888 or 604.875.4252 www.vanhosp.bc.ca



SINGAPORE AIRLINES





### Sixgill sharks

### Why is swimming next to these large sharks like swimming back in time?

Given its large size, broad, flat face and slow, deliberate motion, the bluntnosed sixgill shark may look like a throwback to Jurassic Times. But these deep-sea sharks aren't very primitive at all. The shark's sixth gill, a unique feature of its family the *Hexanchiformes*, and other parts of its well-adapted anatomy, are recent, specialized innovations. They're simply different from the majority of today's modern sharks.

According to the most accepted version of the shark family tree, they belong to a whole other branch: the squalomorph sharks which living representatives are limited to dogfish, the Greenland shark, and the six and seven-gilled sharks, which probably split from a common ancestry around 200 million years ago, the age in which the oldest Hexanchiform fossils are found. "There is nothing remarkable in the separation of the lineage," says sixgill researcher Dr. Robert Dunbrack. "Lineages split continually. Since most lineages go extinct, the only surprising thing is that there are still Hexanchiform species around today, 200 million years later."

Scientists may know more about the sixgill shark's past than they do about its current biology. Like other northern water sharks, and especially the deep water ones, basic information about the sixgill's lifecycle isn't known. Scientists aren't sure how long it lives, how fast it grows, how often it reproduces, or even why it migrates from its usual depths of around 2500 metres to the shallower British Columbia waters each year.

Flora Islet is world famous as one of the only two places where a diver can count on seeing the giant sixgill shark. Some of the smaller sixgills are about 8 feet long and much larger ones have been spotted. These sharks swim slowly along the bottom and can easily be matched by divers. Swimming along side one of these docile giants is one of the most amazing thrills any diver can experience.

### Wrecks of Vancouver Island

Every rugged coastline close to major economic centers is densely dotted with ship-wrecks. Vancouver Island and Juan de Fuca Strait being the entrance the US Pacific North West and western Canada is certainly no exception.

A coastline that has been dubbed the Graveyard of the Pacific and The Unforgiving Coast, a clear testimony to the many human traa-



edies that have taken place here. A popular saying goes that there is a wrecked ship for every mile of coast. In reality this is most likely an underestimate because of all the many shipwrecks that went down unnoticed. In the days of sailing ships, before they had engines, not to speak of radars, radios and GPS, a severe storm would often spell the end for several ships at the same time. Sometimes there is a record of these tragedies, sometimes not. In those days, more often than not, you only learnt that a ship was probably lost at sea because it failed to show

> up at its destination. Ignorance of the local geography, a

local geography, a tired and overworked crew, a vessel unfit to sail, surprise winds and greedy shipping agents who overload on cargo, have all contributed to the shipwrecks and many tragic losses of lives off the Vancouver Island coast.

In many cases, all the available information was the name of the vessel and where it probably sank, sometimes extracted from insurance records, or newspaper notices. Later in history, information obviously became more accurate but generally it is mostly the fate of larger

vessels which is known. But the wrecks come in all sizes and varieties. There are Canadian and foreign vessels, war ships, freighters and passenger ferries as well as working tugs, lumber barges and small craft lost on the rocks and breakers. The ocean did not distinguish between them.

Wreckdiving As in many other parts of the world, there are laws in place to protect historic wrecks in British Colombia but also a plethora of wrecks to explore. Sometimes wrecks are found by random searches, which have recently been greatly facilitated by the advent of affordable sidescan sonars, which build a very precise picture of what lies on the bottom. It

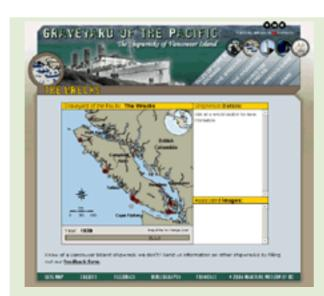
is also possible to begin the search by researching in libraries and archives to find information about the type, construction and special features of the wreck, and hopefully also about its location, and the conditions under which it sank.



Other useful and interesting links:

Underwater Archaeological Society of British Columbia

Dive.bc.ca



### Graveyard of the Pacific! www.pacificshipwrecks.ca

This is an excellent website about the shipwrecks off Vancouver Island. It is made and operated by the Maritime Museum of British Columbia, and is one of those rare pleasant surprises where design, database, message and usability actually works together in a sensible whole.

A section called "Shipwreck Times" features ten stories of shipwrecks along the Vancouver Island coast, gives a series of good exaples of how different the shipwrecks are, and that

reflect a long historical era. From Boston, Tonquin and Lord Western which date back to the early years of trade, and exploration by Americans and Europeans around Vancouver Island, to examples of how even modern freighters are not safe from the rough coast.

Most interesting is the interactive wreckmap. Under the map is a slider that one can pull along a time axis that goes from 1750 to present day 2005.





To screenshots of the interactive wreckmap. LEFT: the shipwrecks in the year 1908. RIGHT: the year 1928

The interactive map only seems to work properly in Internet Explorer. There seems to be a problem displaying it in NetScape Mozilla/Firefox. ■





Text edited by Peter Symes Photos courtesy of the ARSBC and Divers Choice

Artificial reefs are created when vessels are sunk in a special area. This is where ARSBC comes into the picture. The Artificial Reef Society of British Columbia is the Canadian non-profit organisation behind a series of spectacular and highly publicised sinkings of predominantly decommisioned warships during the past decade.


Since 1990, the ARSBC has created six dive sites in British Columbia. The Coastal Freighter and former WW2 supplyship GB Church was was the first project of the ARSBC and Vancouver Island's first artificial reef, sunk in Princess Margaret Marine Park in 1991. It served an important role as a proving ground for the larger and more complex naval artificial reef projects that were to follow.

Preparation of the ships meant cleaning them down completely, including cleaning all fuel and oil lines and removing all environmental hazards, often gutting them all the way

down to the bare steel. As diver safety is, obviously, an important consideration it also means cutting holes for diver access, removing any hazardous obstacles and either sealing off confined spaces or opening them up for easy entry and exit.

The sinking sites were often chosen for close proximity to local dive shop operators to enable positive economic spin-offs from the new diving attraction, and for a flat sandy bottom on which to land the ship. All coast guard and navigation requirements also had to be met when choosing locations.

The sunken ships have quickly since became overcome with rich marine life including octopus and wolf-eels, and today they are testimonials to the positive environmental impact that



Sinking of HMCS Cape Breton





The HMCS The Saskatchewan was sunk in two steps. On the day prior to the sinking, the engine room was flooded in an attempt to lower the ship's center of gravity ▶



artificial reefs have on the marine ecosystem. Not only do artificial reefs promote marine life, they also reduce diver impact on surrounding natural and historical shipwreck dive sites by diverting diver traffic from those sites.

The 111m destroyer escort Chaudiere was sunk in Sechelt Inlet in 1992, and aided by these experiences a second naval ship soon followed. On a beautiful September day in 1995 surrounded by more than 1,200 boats, aircraft and thousands of spectators, the former antisubmarine destroyer Mackenzie was sent to the bottom too. She now rests on the seafloor off Sidney in about

33m of water. The site is just north of the USA - Canadian border and marker buoys are attached to the bow, bridge and stern of the ship for direct access to the ship from the surface.

Columbia, located near Campbell River, was the third naval destroyer sunk by the ARSBC as an artificial reef, just nine months after Mackenzie, Again, knowledge gained from two prior destroyer projects further improved the preparation efficiency, diver access and safety features incorporated into the ship. In addition to the explosives used to sink the ship, the crowd was treated to a spectacular display of pyrotechnics that lit the guns of Columbia as

a final salute to her tour of duty. She sank to the bottom in three minutes and forty-five seconds, bow first.

Then followed the destroyer Saskatchewan which was sunk in 1997 off Snake Island. a few miles east of Nanaimo. The site has mooring buoys adjacent to the ship and marker buoys attached at the bow, bridge, and stern of Saskatchewan. This fourth sinking of a destroyer was also the subject of a International contest to "push the button" and sink the ship. Cousteau Society sponsored the contest as a fund-raiser to replace its former ship Calypso which sank two years earlier following a collision in Singapore.

The ARSBC writes on its website that it went through a great deal of trouble to make this wreck diveable for all skill levels by cutting many large holes at close proximity



▲ The HMCS Cape Breton before ARBSC took good care of her.

to each other the length of the ship. Although an exit is visible from any entry point along the ship, it is still highly recommended that divers receive proper wreck training before penetrating the vessel.

2001 then saw the creation of the world's largest artificial reef sinking when the 111m former WW2 Victory ship HMCS Cape Breton was also sent to the ocean floor near Snake Island where she now rests at 40 metres below the surface.

The ARS-540 is a decommissioned Boeina 737-200 airframe that was donated to the Artificial Reef Society by Qwest Airparts Ltd. of Memphis, Tennessee. Why the number 540? Why the cryptic name ARS-540? Well, the Air Canada internal designation of the plane was FIN-540, and ARS stands for Artificial Reef Society. The new reef project has been quite a while in the making, but the plane is still waiting for the sinking permit to be issued by Environment Canada. The plane is still in Comox, but is being stored on a lot, which the owner wants to develop, so he wants the plane out of there asap. The Comox Valley Dive Association has begun an impressive fund-



### Become an ARSBC Member!

Would you like to dive on the most interesting un-natural sites in B.C.? Would you like to help out to maintain and monitor - or just dive for fun - the 6 (and soon to be 7) wreck sites which the ARSBC has created? Would you like to meet other divers with similar interests? Then we'd like to invite you to become a member. Visit ARSBCs Members' Page for more details and an application form.

Click here: www.artificialreef.bc.ca



▲ ABOVE: The 737 is the ARBSC's next project. However as this magazine goes to press, the former jet is still waiting for the sinking permit to be issued by Environment Canada
 ▲ TOP LEFT: Diving the Saskatchewan

X-RAY MAG: 4: 2005



Diving the Saskatchewan ▶

EDITORIAL FEATURES TRAVEL NEWS EQUIPMENT BOOKS SCIENCE & ECOLOGY EDUCATION PROFILES PORTFOLIO CLASSIF



▲ The sinking of the HMCS Mackenzie in 1995. She went under in 3 mins, 45 secs. Photos: ARSBC's website

raising and promotional effort for the 737 artificial reef. The CVDA has a limited number of advertising and sponsorship opportunities available, and would be happy to discuss the possibilities with you further. All gold level sponsors will receive a limited edition bronze statue by Simon Morris (morrissculpture.com) of Saltspring Island. Additionally, all donations can have tax receipts issued.

Until the sinking date, the 737 is being stored beside a marina in Courtney, in full view of the public. Then, after it's sunk, every diver to the new artificial reef will see your company's logo for years to come. Click here for more information.

### **Underwater Treasure Hunting**

Along the east coast of Vancouver Island is the city of Nanaimo, one of North America's premier dive destinations, but did you know that there are treasures to be found in the emerald waters that surround the harbour city? We are not just talking about the amazingly abundant sea life and healthy marine environment, we mean actual treasures. Well! Tokens for treasures — Citizen Watches to be exact.

As a part of the promotion of the wrecks, a long-time locally-owned jewelry store, Grassicks, donated women's and men's Citizen Watches. Tokens were created and hidden amongst the wrecks by members of the Nanaimo Dive Association. To date, none of the three tokens have been found. For those planning to search for them, the only tip we can offer is that there are two tokens to be found within the Cape Breton wreck—one at recreational level and the second at technical level. The third token is somewhere amidst the wreck of the Saskatchewan.

For information on dive charters in Nanaimo, call 1-250-756-0106 or visit Tourism Nanaimo's website:

www.tourismnanaimo.com

Tourism Vancouver Island's website: www.islands.bc.ca



**Rivtow Lion** was sucessfully sunk on February 6th, 2005. The Rivtow Lion is a 157-foot (47 metre) long North Sea Rescue Tug. Built in 1940 in Selby England, she was originally named the HMRT (His Majesty's Rescue Tug) *Prudent*, later named HMRT *Cautious* in 1947 and finally becoming *Rivtow Lion* in 1966. This 561-ton vessel was first stationed in Iceland and the Shetland Islands. Built to tow convoy ships damaged by German U-boats in WWII, these tugs accompanied convoys

across the North Atlantic on a three week voyage through winter gales and U-boat attacks, towing damaged ships in all kinds of weather. She was part of a rescue fleet that saved 140 American, 245 allied and neutral ships, 750 British and Commonwealth ships along with 245 allied warships and millions of tons of supplies during the war.

Source and photocredit: www.oceanexplorersdiving.com

### **West Coast Dive Package**

Advertisements

Port Alberni's Coast Hospitality Inn is offering a year-round West Coast Dive Package from CAD155 per person based on double occupancy. Package includes two dives with Six Gill Adventures, breakfast, boxed lunch, dinner, and one night accommodation in a Coast Comfort Guest Room. Guests will be whisked via the Alberni Inlet on a short ride to the dive sites. Experience the wonder of Barkley Sound...reefs covered in stunning sponges and hard corals, sea lions, and possibly a glimpse of the elusive Six Gill Sharks. Rental equipment available for additional charge. For more information, call 250-723-8111 or visit **portalberni.coasthotels.com** 

### **Snorkelling with Seals**

Get up close and personal with harbour seals during a snorkelling experience unique to Nanaimo. Guided excursions allow snorkellers to spend up to two hours in the water with the playful and curious critters that make their home at Snake Island, a short boat trip outside of Nanaimo's harbour. Dive operators offer snorkelling tours from CAD 75 per person which includes all necessary equipment.

Stay and play in Nanaimo with a Seal Adventure Package starting at CAD189.95 per person based on double occupancy. Package includes two nights accommodation, two snorkelling adventures, and a number of extras. One night packages available.

For more information or to book your snorkeling and accommodation package, call 1-250-753-1246 or visit **www.buccaneerinn.com** 



Seismic activity on the Endeavour Ridge

An underwater eruption some 200 miles off the coast of Vancouver Island may be under way. Recently the area has been rocked by thousands tremors, most tiny, but some exceeding magnitude 4. "It has been going

on long enough that we're pretty sure lava is moving," said Edward Baker, an oceanographer at the Pacific Marine Environmental Laboratory, which is part of the National Oceanic and Atmospheric Administration (NOAA).



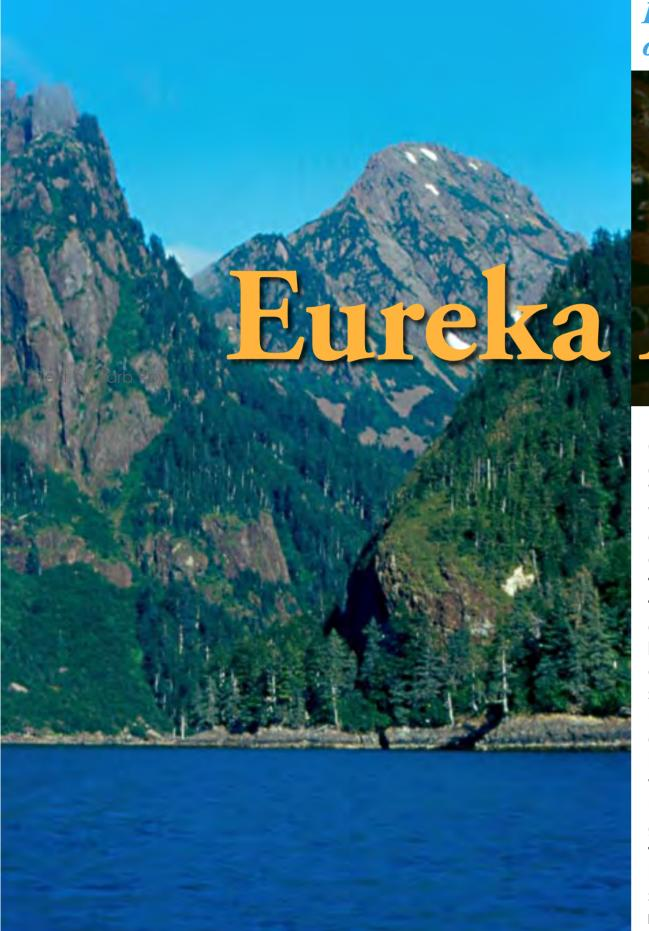
THE LIVING EARTH® INC./EARTH IMAGING

Researchers keep

scientific instruments packed and ready to go so they can act quickly when an underwater eruption starts. The Juan de Fuca plate, is a tectonic time bomb capable of producing earthquakes and tsunamis on par with the disaster that struck the Indian Ocean in December. "An eruption along the ridge doesn't directly raise the risk of an earthquake on the subduction zone. But the regions are closely linked, like pieces in a puzzle. We really don't know what to expect," Baker said.

Among the researchers tools is a network of Navy hydrophones originally used to monitor enemy submarines. The sensitive instruments can detect underwater earthquakes that are too faint and far away to be picked up by land-based seismographs. "It's left over from the Cold War, and it's become very useful," Baker said. "But even I'm not allowed to know where the microphones are. The sensors located the shaking on the Juan de Fuca Ridge, where fresh oceanic crust forms as tectonic plates pull apart and magma wells up from deep within the earth. This seafloor spreading is slowly forcing the Juan de Fuca plate under the North American plate, creating a subduction zone that has unleashed massive earthquakes in the past.





Diving the Land of the Midnight Sun...



Colorful Northern Lights danced across a late evening sky in Whittier, Alaska. As my husband, Wayne Grant, and I donned our scuba gear for our first night dive in this mysterious Land of the Midnight Sun, I wondered if the native legends were actually true, and that the dancing lights were actually happy spirits enjoying a night of play. At the same moment this beautiful and unusual phenomenon took place above us, we saw the water bubbling in the boat's wake sparkle with phosphorescence below us. The lights of the sea and sky glimmered as if waiting to illustrate a magical story. Wayne handed me my camera, and we submerged into the glassy, calm realm of the aquatic world.

Within seconds, I spotted several Dungeness crabs, causing them to flee from our approaching path of light. Although the water was 49 degrees, visibility was particle-free and excellent. As the depth gradually increased, we noticed an abun-

dance of red rock and hermit crabs, huge sea stars, shrimp, and an odd-looking juvenile Alaskan king crab. To walk, the baby king crab stood tall on its prickly pink spikythin legs and moved with uncanny speed. Just a few meters ahead, Wayne had a flounder in his sights and encouraged me to follow. In an undulating motion, the flat fish slowly moved forward trying to keep up with Wayne's light. Little did we know we were following the small flounder along a pre-marked trail to the remains of an old 'bush' plane. Careful not to stir up the sediment, we surveyed the site



■ CENTER: Snakelock Anemone

▲ RIGHT: Nudibranch, White-lined Dirona

Text by Barb Roy Photos by Barb Roy, NOAA Photo Library, Alaska Tourism





X-RAY MAG: 4: 2005 EDITORIAL FEATURES TRAVEL NEWS EQUIPMENT BOOKS SCIENCE & ECOLOGY EDUCATION PROFILES PORTFOLIO CLASSI



▲ Anemone, Fish-eating Urticina

with our torches. I noticed two big eyes peeking over a portion of debris. In the process of approaching the site, we must have attracted the attention of a curious medium-sized giant Pacific octopus. Instantly a game of hide-and-seek developed. Needless to say, this quirky,

almost comical, octopus held our

attention for the rest of the dive. We took the opportunity to take some close-up and macro shots.

### Alaska

The state of Alaska encompasses 587,878 square miles (1,522,596 square km). Past explorers were drawn to this vast terri-

tory known in search of gold and fame. Today, visitors are held in awe of Alaska's extremely long summer days— hence the reference, land of the midnight sun—and the seemingly endless supply of majestic scenic beauty. Among these adventurers, are often a number of curious divers yearning for a chance to explore a por-

tion of Alaska's extensive underwater terrain. For the truly daring, this cold water haven can offer a seemingly endless supply of exploratory possibilities.

For our excursion, Wayne and I chose the month of September to explore the Alaskan coast. By doing this, we avoided large crowds of tourists and took advanDid you get the previous issues of X-RAY MAG?
They are
also free



MALAYSIA. Coralreeefs after the Tsunami. Whalebeachings. Tragedy in South Africa. Nemos Nose The Science of Fish Fashion, Ice Diving in Russia. Tod Essick.

Link: X-RAY #3



Diving in the Himalayas, Swimming with Orcas in Norway, El Dorado in the Philippines. Gaansbai in South Africa

Link: X-RAY#2

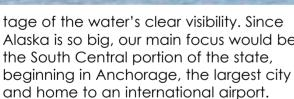


Featuring Belize's Blue Hole; Tasmania;
Balmorhea, Texas; Norways Egersund,
Liveaboard on Lake Baikal, Siberia

Link: X-RAY#1

X-RAY MAG: 4: 2005 EDITORIAL FEATURES TRAVEL NEWS EQUIPMENT BOOKS SCIENCE & ECOLOGY EDUCATION PROFILES PORTFOLIO CLASSIFII

## Alaska



### Diving

Several dive facilities are available in Anchorage for rentals, air and overall site information. They informed us,

that due to the melting glaciers, spring and summer water run-off carries fine silt to the ocean sometimes producing an underwater 'cloud layer.' Therefore, visibility is usually best during late fall, winter and early spring months ranging from 35 to 90 feet depending on the location. With water temperatures of 30 to 45 degrees F, winter snowfall can pose a problem with regard to access to some shore locations. Summer months, however, tend to yield 20 to 60 feet, with water temperatures of 50 to 60 degrees F. With this in mind, I'm glad we brought drysuits! After obtaining a map of our first underwater destination, Smitty's Cove, we were on our way to catch an auto shuttle train, or rail-ferry, to the secluded

community of Whittier.

### The Seward Highway

From Anchorage we headed south past the Potter Point State Game Refuge

for about 46 miles (75.2 km) down the Seward Highway. I could not believe the scenery! Shades of lavender Lupine flowers bordered the winding curves around Turnagain Arm, a shallow stretch of water extending from Cook Inlet. This is where bore-tides, up to five feet high, are often seen as walls of water race across the

mud flats with incoming tides. Beluga whales can also be seen contently feeding offshore during the summer. I had to keep telling myself this was all REAL and not a show on

▲ Denali National Park ■ Prince William Sound ▼ Alaskan Railroad

the Discovery channel!

Although visitors can now drive to Whittier, through two consecutive tunnels, the Alaskan Railroad also offers a passenger/vehicle train, which travels along the same path. If time permits, Portage Glacier is a great side trip, only a few extra miles beyond the train depot.


Opting for the rail transport, it didn't take long for the gentle rocking to put Wayne to sleep. We passed beautiful wildflower fields, tinted with colours of autumn and scenic waterfalls rolling off the mountainside. As we exited the last tunnel, the train entered into a valley nestled between more mountains. Continuing past a magnificent display of water falling from the base of blue-green mountaintop glacier, and past a colony of nesting shorebirds, we pulled to a stop in the middle of town.

### Whitter

The U.S. Army established Whittier during World War II for its secluded strategic location in Prince William Sound. To this

tage of the water's clear visibility. Since Alaska is so big, our main focus would be the South Central portion of the state, beginning in Anchorage, the largest city

For two hours, we mulled over maps and possible dive sites at a popular java joint called Café Del Mundo. Our plan was to squeeze in the sight-seeing, wildlife photography, gold panning and souvenir shopping around the diving. Faced with a possible mutiny, I reluctantly agreed.







COUNTER-CLOCKWISE FROM TOP RIGHT:

- Portage Glacier ▶
- Grunt Sculpin fish ▲
- Curious Lingcod ▲
- Diver encounters wolf-eel ▶

day, Whittier still possesses a quaint remote-location charm, attracting thousands each year for fishing and whale-watching charters, kayaking and wildlife tours and scuba diving.

We headed for Smitty's Cove (where we later did our night dive) down a gravel road along the waters edge. Parking is readily available, for a nominal fee, but public washrooms are scarce on site. A wide concrete path leads into the water making entries and exits easy. Other divers, already finishing their first dive, were warming up pots of water for some tea. Visitors might want to add a portable stove and a pot to the packing list.

### Smitty's Cove

Wayne and I geared up and entered the cool refreshing cove. Once underwater, we gradually descended with the sloping

bottom to 90 feet (27 meters), at the outer perimeters of the cove. There, we found a field of white, thin, five to six-feet tall Sea Whips. A few tiny Basket Stars clung to several whips, gently swaying in a slight current. Heading back to shallower depths, we paused at 50 feet (15 meters), to watch an adult wolf eel out in the open. It paid us little attention as it foraged through an overgrowth of groundcovering kelp in search of a tasty snack of green urchins, crabs or perhaps a bed of swimming scallops. Shrimp, lingcod and painted greenlings were among the cove's other many residents. Tiny decorator crabs busied themselves, gathering new décor for their shells near a bunch of old pipes and other debris. At 30 feet (9 meters) we came across the skeletal remains of an old barge. This was my favorite attraction, as the area teamed with juvenile green-

ish brown tubesnouts and a variety of colourful nudibranchs. Reddishorange California sea cucumbers, multi-coloured sunflower stars and small white metridium anemones added even more to the collage. Both wide angle and close-up photography worked well at this location.

### Glacier gazing

With an ample supply of accommodations, restaurants and campgrounds, Whittier also offered some excellent hiking trails. After a short hike and our night dive, Wayne and I opted to stay overnight and take in a bit of sightseeing on Phillips' 26 Glacier Cruise the following day.

During our cruise we passed glacier after magnificent glacier. Bird rookeries, breaching whales and furry sea otters filled our view. As divers though, we really wanted to have them stop their high-speed



X-RAY MAG: 4: 2005 EDITORIAL FEATURES TRAVEL NEWS EQUIPMENT BOOKS SCIENCE & ECOLOGY EDUCATION PROFILES PORTFOLIO CLASSIF

### Trawling to be banned near Aleutian Islands



Trawling, in which boats drag mammoth nets along the sea bottom for miles, can easily crush the long-lived, brittle creatures on the Aleutian sea floor, which scientists believe may be the most diverse and abundant cold-water coral and sponge habitat on Earth. Scientists believe the coral may help incubate a fertile fishing area that helps supply a significant portion of U.S. seafood.

Therefore, in a plan to protect the deep-water corals and sponges that help nurse Alaska's fishing grounds, commercial trawling nets will be

banned from more than a million square kilometers of ocean near the Aleutian Islands. This is the largest area ever closed to fishing solely for conservation.

A whole new approach to protecting the rocky, colourful seafloor habitat has thus been initiated. Coming shortly after two scientific panels proclaimed the world's seas were in ecological trouble, the decision signals a shift in thinking about how to manage oceans, and puts new pressure on the bodies that oversee fishing in Atlantic, Pacific and Gulf Coast waters to follow suit.

Typically, entire oceans are open to fishing except in areas that have been specifically set aside to protect sea lions or rare birds, or to rebuild fallen crab stocks, for example. In this case, the opposite approach was taken. It recommended outlawing bottom-trawling everywhere in the Aleutians, except in the some 65,000 square kilometers of seas where boats fish today, minus a few

coral-rich areas that already are off limits. It will prevent the industry from spreading out into the Aleutians and further destroying coral, which ultimately could prove to be essential to the ecosystem.

The action was mainly fueled by an explosion in coral exploration, and the quest to understand its role in the ecosystem. In recent years, scientists have been taking deepsea submersibles 350 meters or more deep along the volcanic flanks of the Aleutians. Here they found acres of coral gardens: red corals shaped like a Joshua tree; sponges shaped like spatulas, barrels or crooked human fingers; and a 1½ meter sponge that looked like a little girl's piatails. They were a brilliant green, violent shades of orange and bright yellow. Scientists even saw a lone predatory sponge that captured crustaceans for food. More than two dozen were coral species found nowhere else on earth.



Bringing a huge trawl aboard a commercial fishing vessel. (Filephoto NOAA)





X-RAY MAG: 4: 2005 EDITORIAL FEATURES TRAVEL NEWS EQUIPMENT BOOKS SCIENCE & ECOLOGY EDUCATION PROFILES PORTFOLIO CLASSIFI



## 400 - Cup Gorgonian Hydrocoral Soft Soft Aleutians Bering Sea Gulf of Alaska

### Alaska

catamaran, so we could jump in and check out all these critters below all the breathtaking scenery! Yes, another day in Alaska's paradise, I thought to myself as we boarded the train.

### Seward

Seward, our next destination was another 80 miles (129 km) south over Turnagain Pass (elev. 988 feet / 301 m) and through Chugach National Forest. Coming into Seward, we detoured long enough to visit Exit Glacier. Although they do not permit this now, I had never touched a real glacier before today! It wasn't as cold as I thought it would be... The Alaska SeaLife Center is another attraction worthy of investigation, located on the water downtown. A diver can see firsthand the various species of marine fish and invertebrates they may encounter, before they even get wet.

While shore diving in Seward is limited to a handful of sites, most requiring a climb over large boulders, there are several seasonal dive charters available. We came across two, one based in Anchorage, Dive Alaska, and another based in Sterling, The Dive Shop.

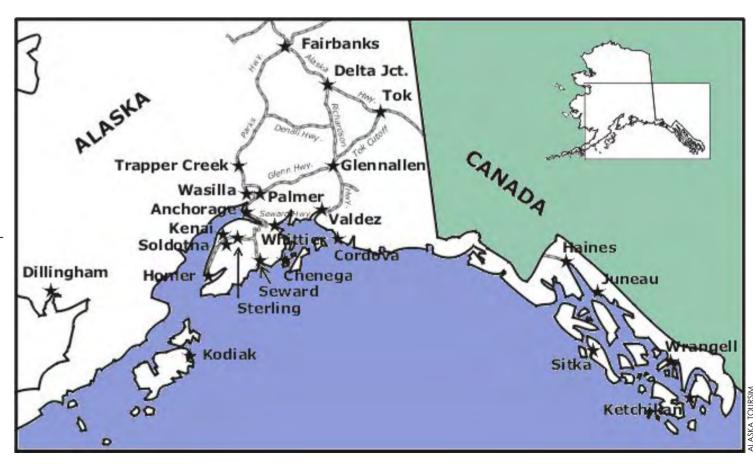
### **Barwell Island**

It was great to have an opportunity to explore Resurrection Bay, so we arranged a dive to Barwell Island the next morning with Ed Lindquist, owner of The Dive Shop. Ed met us at the boat harbor with his 22-foot (6.6 meters) Seasport boat. In no time at all we are heading down the long narrow passage of Resurrection Bay. The water was as smooth as satin sheets, making it easy to spot a small group of sea otters lounging in the sun. Sea Lions, Bald Eagles, and shore birds were all around. I was really impressed with the rugged mountain coastline running parallel on one side of the bay and the weather-beaten islands on the other.

Barwell Island turned out to be a very remote chunk of rock, open to the fury or the Gulf of Alaska. It was surrounded by clean blue ocean water. Looking at the island up close, I could see

- ◀ TOP LEFT: Barwell Island reef wall
- BOTTOM LEFT: Chart of coral growth in Alaska regions
- ► TOP RIGHT: View of The Sleeping Lady from Anchorage, Alaska
- ▶ BOTTOM RIGHT: Map of marine parks in south eastern Alaska







- ▲ TOP LEFT: Orange Peel Nudibranch
- ▲ BOTTOM LEFT: Year-round diving at Whittier
- ▶ TOP RIGHT: Weathered Island, Resurrection Bay
- ▶ BOTTOM RIGHT: Sculpin at Barwell Island

### Alaska

years of erosion caused from enormous pounding ocean swells and surf. Today however, it was calm and weather permitted an exploratory dive on the open ocean-side, which was normally unreachable.

We descended to a carpet of tan and yellow encrusting northern staghorn bryozoan covering the ocean's floor. Macro size brittle stars stretched tiny red arms out from the their tangled shelter to filter the water. Clusters

of red and pink sea strawberries (soft coral) dotted the terrain as we continued to the 60-foot (18 meters) range. The various porifera (sponge) included; yellow breadcrumb sponge, orange finger sponge and brown chimney sponge housing juvenile rockfish. Stripped prawns, orange and red anemones and an assortment of invertebrates filled my macro framer, causing me to fly through my film way to fast!

A similar environment was discovered on the inside of the island during our second dive. Thankfully I had switched to a 50mm lens, because a friendly wolf eel peeked out from its den of invertebrate-covered boulders. With huge round eyes on a flabby gray mottled face, the eel stared out at us with curiosity. Realizing that some adults can attain a length of up to eight-feet, we guessed this one to be pretty close to that. With a diet of giant red sea urchins, no wonder they are so unusual critters.

As we continued on, we came across huge rock faces, also blanketed in invertebrate life. In some areas it appeared that nature had painted a canvas of orange tunicates, yellow cup corals, tan feather stars and white sea squirts. In some areas I found pink mouth hydroids and multicoloured painted anemones. Huge Snakelock (or Crimson) anemones sat high on rocks, with their


long delicate tentacles gathering food in the surge. White-spotted (Tealia) anemones, yellow and white coloured swimming anemones and lacy orange peel nudibranchs were everywhere. Both dives proved to be superb for wide angle, close-up or macro photography.

Before heading back Ed took us around the island to get some shots. An old wartime shelter could be seen from the highest point. It must have been some kind of a lookout where soldiers would watch for approaching enemy ships during times of war. Now, the only fighting that goes one is from squabbling nesting seabirds.

As we passed by Fox Island, Ed pointed out the location of a sunken barge. Covered in a growth of kelp, the wreck is home to a countless number of fish, nudibranchs, a pair of wolf eels and several giant Pacific octopuses.

### **Afterwords**

During our journey back to Seward,
Wayne and I were already planning
our return journey. Homer, Seldovia,
Kodiak Island and hiking through Denali
National Park were added to the next
adventure's agenda and I'm sure time
won't pass by quickly enough!





X-RAY MAG : 4 : 2005 EDITORIAL FEATURES TRAVEL NEWS EQUIPMENT BOOKS SCIENCE & ECOLOGY EDUCATION PROFILES PORTFOLIO CLASSI



**History** The 13 American colonies broke with Britain in 1776. They were recognized as a new nation called the United States of America after the 1783 Treaty of Paris. Thirty-seven new states and overseas possessions were added during the 19th and 20th centuries as the nation expanded westward over the North American continent. The Civil War (1861-65) and the Great Depression of the 1930s were the two most traumatic experiences in the nation's history. Victories in World Wars I and II as well as the end of the Cold War in 1991, has boosted the US into a seat as the world's most powerful nation state. Rapid advances in technology encourage a steadily growing economy marked by low unemployment and inflation.

**Geography** Located in North America, the U.S. borders both the North Atlantic Ocean and the North Pacific Ocean, between Canada and Mexico; Total area: 9,631,418 sq km, land: 9,161,923 sq km, water: 469,495 sa km: Coastline: 19,924 km: Terrain: vast central plains, mountains in the West, hills and low mountains in the East; broad river valleys and rugged mountains in Alaska; rugged, volcanic topography in Hawaii; Lowest point: Death Valley -86 m; Highest point: Mount McKinley 6,194 m; Natural resources: coal, copper, lead, molvbdenum, phosphates, uranium, bauxite, gold, iron, mercury, nickel, potash, silver, tungsten, zinc, petroleum, natural gas, timber; Natural hazards: tsunamis, volcanoes, and earthquake activity around Pacific Basin; hurricanes along the Atlantic and Gulf of Mexico

coasts; tornadoes in the midwest and southeast; mud slides in California; forest fires in the west; flooding; permafrost in northern Alaska, a major obstacle to development; Note: The U.S. is the third-largest country in the world by size after Russia and Canada, and by population after China and India.

**Climate** is mostly temperate, but arctic in Alaska, semiarid in the great plains west of the Mississippi River, arid in the Great Basin of the southwest, and tropical in Hawaii and Florida; low winter temperatures in the northwest are relieved occasionally in January and February by warm chinook winds from the eastern slopes of the Rocky Mountains.

Population 293,027,571 (2004) white 77.1%, black 12.9%, Asian 4.2%, Amerindian and Alaska native 1.5%, native Hawaiian and other Pacific islander 0.3%, other 4% (2000); Note: Census bureau Hispanic numbers are included in the percentages of white, black and Asian groups. Religions: Protestant 52%, Roman Catholic 24%, Mormon 2%, Jewish 1%, Muslim 1%, other 10%, none 10% (2002 est.); Below poverty: 12%

**Currency** US Dollar (USD\$); Exchange rate: USD 1 = EUR .77 **Language** English, Spanish

**Economy** With a per capita GDP of \$37,800, the U.S. has the largest and most technologically powerful economy in the world. It is market-oriented and driven by private individuals and business firms who make most

of the decisions. The federal and state governments buy most of the needed goods and services in the private marketplace.

### Travel:

The Alaska Marine Highway 1-800-526-6731

### www.akferry.com

Alaska Travel Industry Association

### www.travelalaska.com

Alaska Railroad Corporation 1-800-544-0552 or 907-265-2494

### www.akrr.com

Denali National Park and Preserve 907-683-2294 (winter phone) 907-683-1266 (summer phone)

### www.nps.gov/dena

### Diving:

The Dive Shop Ed Linguist, 907-252-9017

### www.scubaalaska.com

Dive Alaska

Scott Anderson, 907-770-1778

### www.divealaska.net

Last Frontier Diving Loic Thomas, 907-222-6706

### www.lastfrontierdiving.com

### **Reference Books:**

*Under Alaskan Seas,* by Lou and Nancy Barr

Alaska Wildlife Viewing Guide, by Michelle Sydeman, Annabel Lund Natural Wonders of Alaska – A Guide to Parks, Preserves & Wild Places, by Kent Sturgis

The Milepost, An annual publication of Morris Communications Corporation ■



Map of the United States of America including Alaska and Hawaii





X-RAY MAG: 4: 2005 EDITORIAL FEATURES TRAVEL NEWS EQUIPMENT BOOKS SCIENCE & ECOLOGY EDUCATION PROFILES PORTFOLIO CLASSIF